Surveys & Legacy Issues

RC Training, Support & Resources Workshop

March 18, 2021





Introduction:

A First Nations organization dedicated to serving and supporting First Nations communities who want to re-establish control over their lands, natural resources, and environment through the historic government-to-government *Framework Agreement on First Nation Land Management*.

RC was established by the LAB to undertake its technical responsibilities to FNs, through:



"Supporting First Nations to exercise their Inherent Right to govern their Lands, Environment and Resources."



Presenters:





Tania Bigstone Survey Advisor Region: Canada



Dave Gurnsey Survey Advisor Region: Prairies



Survey Related Advice:



Land Code Developmental & Operational Phases:

- Review and discuss survey-related information in the Developmental Process
 - Research Reports and Land Description Reports
 - Survey plans and related documents
- Survey Process (including the preparation of related policies and procedures)
- Evolution of surveys compared to existing registered interests

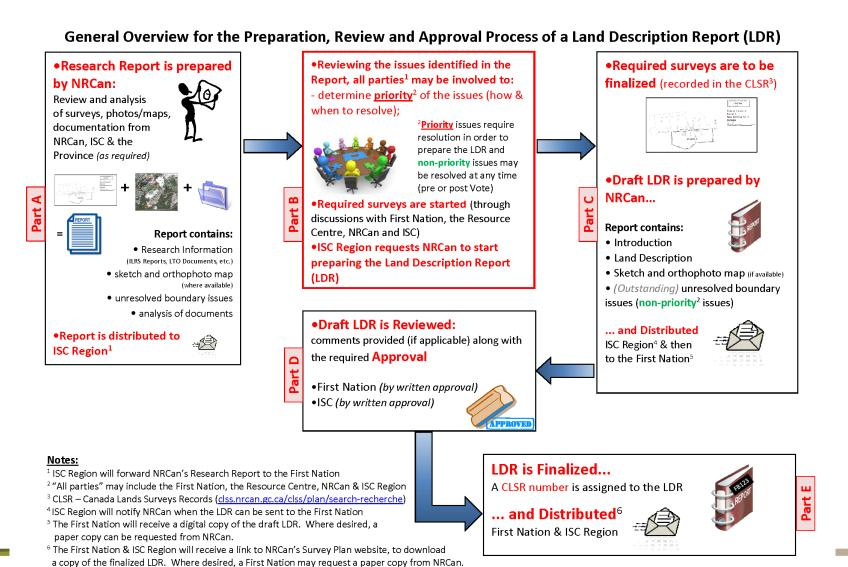
Survey Contract Management:

- Contracting of surveys required for the preparation of the Land Description
- Survey Knowledge Transfer/Training Sessions
- Legacy related Issues Funding Projects



Survey Related Advice: Developmental & Operational Phase

Review of Research Reports & Land Descriptions






rt B ___ may be the most time-consuming part of this process, co-operation and communication between all parties is essential.

Survey Related Advice: Survey Contract Management

t

 Contracting of surveys (identified by NRCan) for the preparation of a Land Description.



FOR PROPOSALS

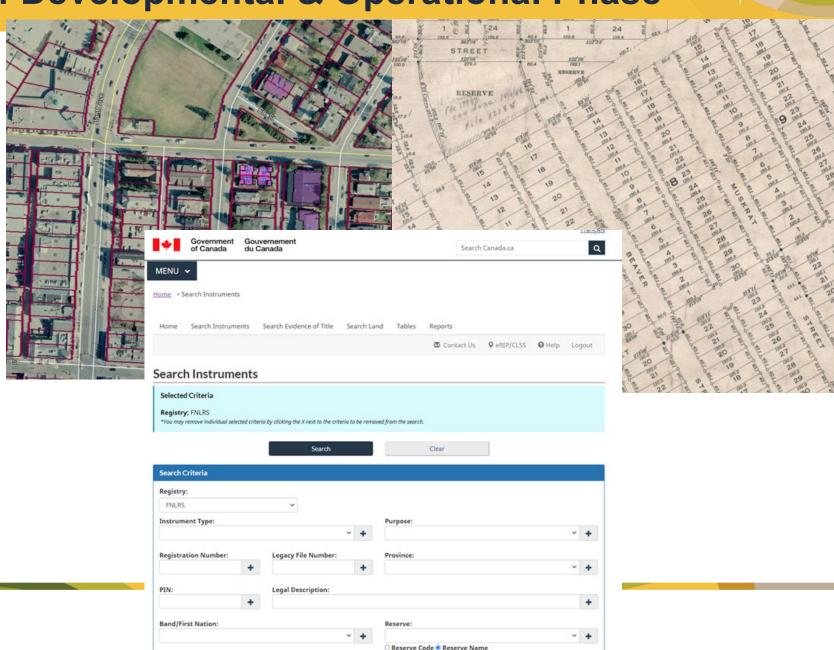






Survey Related Advice: Developmental & Operational Phase

- Survey process documents, policies & procedures
- •Research & outline the evolution of survey plans with registered interests





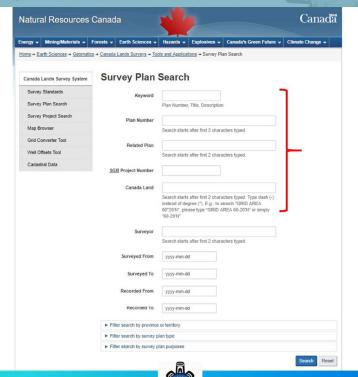
Survey Related Advice: Knowledge Transfer/Training



Survey Sessions:

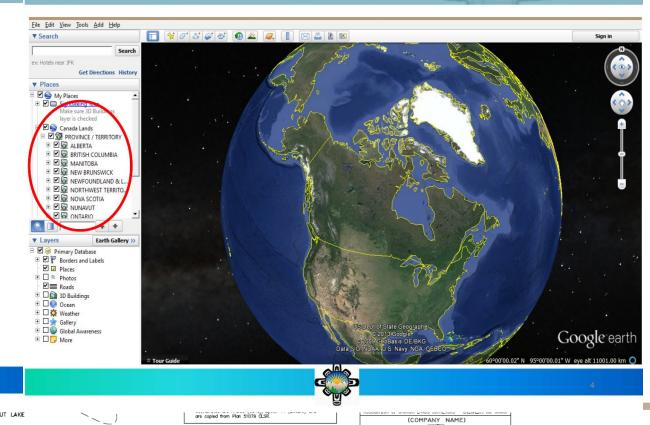
Plan Searches:

http://clss.nrcan.gc.ca/clss/plan/search-recherche



Google Earth: Data - Canada Lands Surveys


http://www.nrcan.gc.ca/earth-sciences/geomatics/canada-lands-surveys/11092





Survey Related Advice: Addressing Legacy Related Issues

 Identification, Review Resolution of Legacy Related Issues





NCN Lands, Environment & Resources NISICHAWAYASIHK CREE NATION

Box 512 • Nelson House, MB • R0B 1A0 • 204-484-2359

October 27, 2020 Mark H. Linklater Aski Governance Manager Final Report for the Legacy Issues Project

BACKGROUND:

Nisichawayasihk Cree Nation (NCN) ratified a land code and individual agreement with Canada to take over administrative and management of eighteen (18) reserve lands in August 25, 2017 and came into effect in October 23, 2017. NCN is located approximately 800 kilometers north of Winnipeg and 80 kilometres west of the city of Thompson. NCN has a population of approximately 5000 where half of people reside on the reserve while others reside in different locations throughout Manitoba.

The areas targeted to have land surveys were within the main reserve IR 170 lands that contains approximately 1860 hectares (4596 acres) of land. The desired number of lots and areas specifically targeted for survey was 150 lots and includes:

- 1. 100 lots in Moore's Bay area (located west side of the reserve)
- 2. 10-15 lots in North side of the reserve;
- 3. 10-15 unregistered interest lots (Manitoba Hydro, RCMP etc);
- 50 lots in new subdivision (intended to be leasehold interest/mortgage lots);
- 5. 5-10 encroachments;
- Manitoba Hydro easement/severance lines.

NCN submitted a request for funding in the amount of \$218,000 for all costs associated with land surveys within NCN reserve lands. IR 170 (main reserve) – this included both the internal and external resources required to initiate proper land surveys and granting/registration of land interests, including leashold/mortgage home ownership. This will also be an important part of Land Use Planning process looking forward and transitioning from the old Indian Act system to the new Land Code system, including NCN recent Master subdivision plan the Nation is currently working towards. The immediate priority of the project was to survey:

- 40-50 lots of approx. 30m x 50m in size at the Moore's Bay subdivision area (some suspected to be within the shoreline severance/easement area);
- 40-50 lots in proposed new subdivision underway; and
- other lots requiring immediate surveys for 9-10 unregistered interests (RCMP, Women's Shelter, Medicine Lodge, Fire Hall, Meetah Supplies, NCN Construction, MTS Communications Tower, and Gas Station).

Historically there has been priority for land management by Canada for external land interests such as Manitoba Hydro, Manitoba Highways, Churches, trading posts and other external land interests; many of these interests have legal land surveys and land interests registered in the ILRS/FNLRS. On the contrary there has been a terrible track record of land management by Canada for internal or band owned interests such as businesses,



Questions & Discussion







SUMMARY - How to access support

First Nation Requests Support





RC Support Technicians / Managers



Land Code Governance

GIS & Traditional Knowledge Communication & Public Relations

Environment

Surveys & Legacy Issues

Land Registry Land Use Planning

Solid Waste Management Law
Development &
Enforcement

LGM & Knowledge Path Tools

