



@magfn.aakii



@magfn.aakii

www.magfn.com

Magnetawan First Nation Species at Risk and Turtle Egg Incubation Program

Lands Manager

Samantha Noganosh

Species at Risk Biologist and Program Coordinator:

Alanna Smolarz

Conservation Biologist and Wildlife Specialist:

Nadine Perron



Alanna Smolarz

Species at Risk Biologist & Program Coordinator



Samantha Noganosh Lands Manager



Nadine Perron

Conservation Biologist and Wildlife Specialist





Species
Biologist &
Coord





tion Biologist life Specialist



Programs & Projects

Traditional Land-Use & Mapping Study

Fish Monitoring Sturgeon & Walleye assessment

Bats of Georgian Bay

Environmental Management Plan

Capital Plan & Land-Use Plan

MTO Highway 69 expansion

Henvey Inlet Wind Farm & **Transmission** Line

AFSAR (10 years)

SAR and Incubation

Network

Indigenous Guardians



Community Based Climate Change Monitoring Program





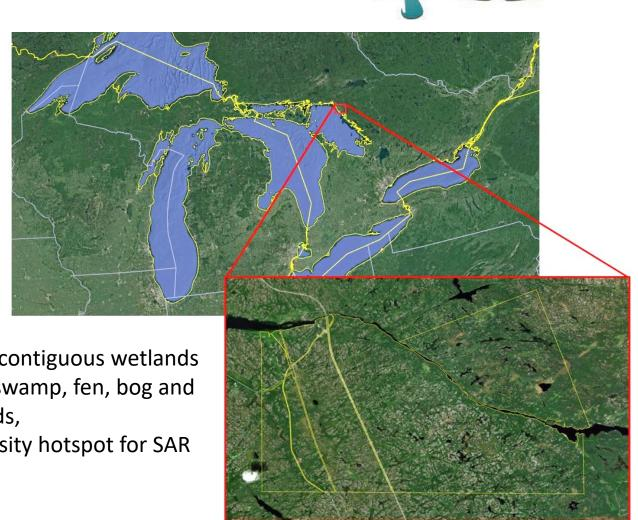
Species At Risk on Magnetawan First Nation



- **Road Ecology**
- **Population Monitoring**
- **Egg Incubation**
- Research Project **Partnerships**
- **Construction Crew training**



- Pristine contiguous wetlands
- Marsh, swamp, fen, bog and peatlands,
- Biodiversity hotspot for SAR reptiles.



SAR Program

- Road Ecology
 - Interaction of reptiles with roads
 - Corridor hotspots
- Population Monitoring
 - Targeted habitat surveys
 - Gestation Sites (Massasauga)
 - Nesting Sites (Turtle)
 - Overwintering Sites (all reptiles)
 - PIT tagging/notching
 - Monitor individual's health, growth, distribution
 - Turtle telemetry
- Community observations extremely valuable
- All used to inform mitigation
















SAR Program



















Turtle Incubation Station on Magnetawan First Nation!


2022 summary:

- ~1500 eggs collected from various species
- Collected from vulnerable locations
 - Flooding/Climate Change
- Parry Sound District...and beyond





In partnership with Georgian Bay Biosphere, Shawanaga First Nation, Scales Nature Park




Turtle Incubation Station on Magnetawan First Nation!

2022 summary:

- Various species
- Released back to their home wetlands
- Increase chances of survival from <1% to 6%





SAR Program: Outreach and education







Indigenous and Northern Affairs Canada Affaires autochtones et du Nord Canada



Environment and Climate Change Canada





















Partnerships (Academic & Industry)

- Increases capacity
- Technical Knowledge sharing!
- Financial support (MSc student positions funded by universities)
 - Often have technician positions available
 - Great for community members
- Connection to community ©
- Emphasize Two-Eyed seeing approaches in any and all research programs
- Starting point for long-term

Some of our favourite resources:

- Ontario Nature: Species information and interactive map
- <u>Land Information Ontario</u>: Mapping resource (wetland shapefiles etc.)
 - NHIC make a map online <u>GIS application</u> (FREE!)
 - NHIC website overall has great information, reporting, resources etc.
- <u>iNaturalist</u>: FREE way to record observations, discuss your findings, get help with ID.
 Connected to another phone app called <u>Seek</u>
- Ontario Turtle Conservation Centre (Turtle Hospital and education center)
- Local <u>wildlife centers</u>*** (Hobbitstee, Turtled Kingston, Sandy Pines Wildlife center, Turtle Pond, Aspen Valley, Shades of Hope etc. etc.)
- Weaving Knowledges website (coming soon)





