

Climate Change RC Assistance in GIS and Land Use Planning

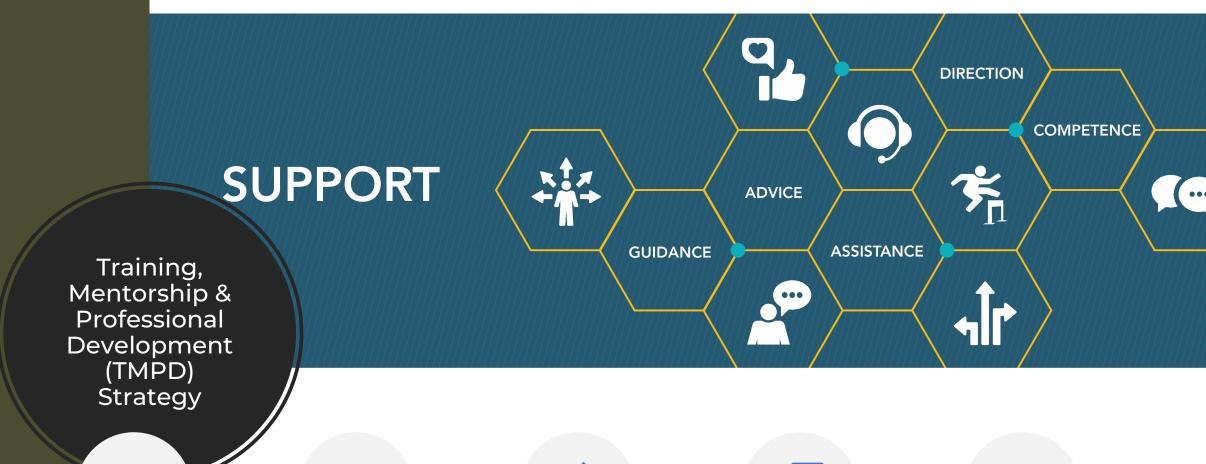
Calgary, AB / Nov 27 & 28, 2019





Presentation Overview

- TMPD Strategy
- Planning Hub
- Direct Community Support LUP
- Direct Community Support GIS & Mapping













WORKSHOPS

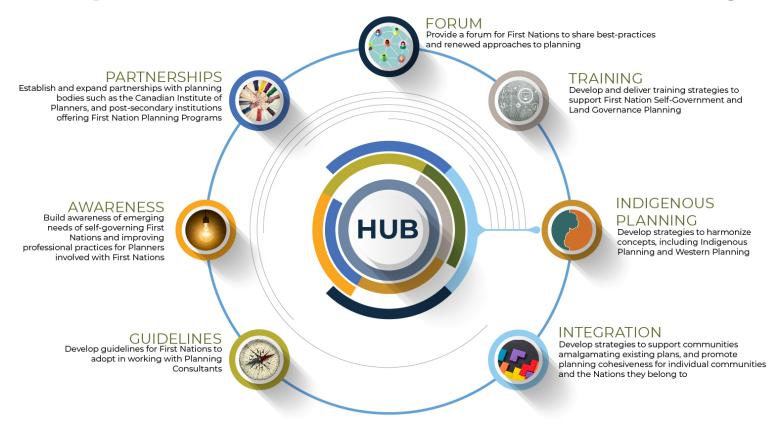
ONLINE COURSES

LAND GOVERNANCE MANUAL

KNOWLEDGE REPOSITORY DIRECT COMMUNITY
SUPPORT



First Nation HUB for Lands Governance Planning



Helping communities move away from the Indian Act by:

Decolonizing Land Use Planning in a New Era of First Nation Self-Government Elevating and Re-establishing Traditional Indigenous Planning Practices Promoting Cohesive and Holistic Environmental Planning informed by Climate Change

Direct Community Support: Community Workshops & Presentations



Lands Dept Staff



Lands Advisory
Committee



Community



Chief & Council

Direct Community Support: Strategic Advising to Chief & Council



Lands Governance Planning in the context of the FA



Developing, Sequencing & Integrating Plans with GIS



Ratification & Endorsement of Plans

Direct Community Support: Community Workshops

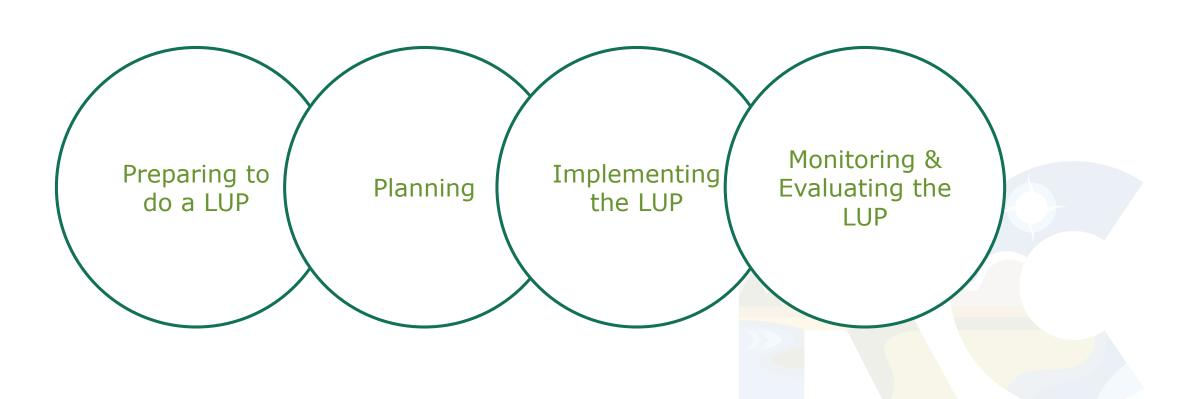
Workshop topics:

- LUP 101
- GIS 101
- Integrating Planning through GIS

Specific focus areas:

As requested by communities

Direct Community Support: LUP Advising & Mentorship



Direct Community Support: LUP Advising & Mentorship



Preplanning/Preparing: LUP Design & Scoping



Vision Statement



LUP Review



Creating a LUP workplan



Planning Orientations with Community

Direct Community Support: Policy & Law Development





Allotment/CP Law





Land Development Procedures



Traditional Use & Cultural Heritage



Soil Permits,
Development
Permits





Other?

Direct Community Support: Communication & Engagement Support



COMMUNITY SURVEYS & QUESTIONNAIRES



SURVEY & QUESTIONNAIRE ANALYSIS



COMMUNITY ENGAGEMENT STRATEGY DEVELOPMENT

Direct Community Support: Working with Consultants



REQUEST FOR PROPOSAL (RFP) DESIGN



PROPOSAL ASSESSMENTS



Plan Maintenance & Updating

Many communities have a LUP that is over 5 years old and may require updating. The RC can provide assistance in reviewing the LUP and coming up with a strategy for updating your LUP.



Direct Community Support: GIS Development



Planning for & implementing GIS



Creating
Community GIS
Standards



Advising & Troubleshooting



Creating a Lands
Inventory Database



Cultural Mapping



Using Maps for Community Engagement



Applying GIS to Lands Governance Planning



Data Governance

Reach out to the RC for support!

Don't go it alone!

We are here to help! The RC offers a free, independent support service for FA Signatories!

We will tailor our support based on your needs.

Thank you!

Contact us:

Daniel Millette, MA, MASA, PhD, RPA, RPP Director, Planning and Readiness First Nations Lands Management Resource Centre Inc. daniel.millette@labrc.com

P: 613-581-2711

Stephen McGlenn, MAP
Specialist, Curriculum Delivery & Planning
First Nations Lands Management Resource Centre Inc.
stephen.mcglenn@labrc.com

P: 778-791-4424

Leeanna Rhodes Specialist, Geographic Information Systems First Nations Lands Management Resource Centre Inc.

<u>leeanna.rhodes@labrc.com</u>

P: (778) 687-1533