

Business and Development

Home / Business and Development / Maps and GIS

MAPS AND GIS

< PREVIOUS PAGE

NEXT PAGE >

WF

<https://www.wfn.ca/business-development/maps-gis.htm>

^ Canada Lands Survey

The Government of Canada Website has information and links on how to access survey information and data for Canada Lands.

CANADA LANDS SURVEYS >

<https://www.nrcan.gc.ca/maps-tools-publications/tools/geodetic-reference-systems/data-canada-lands-surveys/11092>

^ GIS - Regional District of Central Okanagan

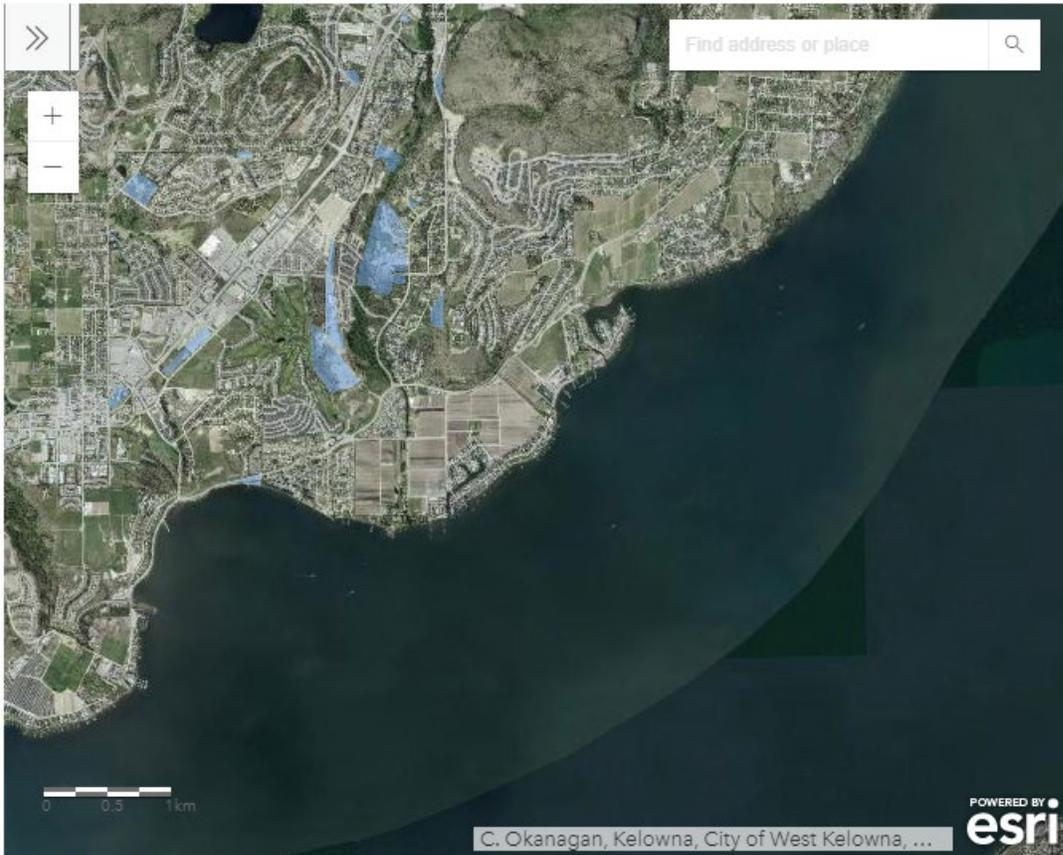
The Regional District of Central Okanagan (RDCO) operates a Regional Geographic Information System used by WFN. Use the GIS to access information about planning and zoning, engineering, parks, environmental planning, fire protection, waste reduction, and more. The RDCO includes Westbank First Nation, Lake Country, Peachland, West Kelowna, and Kelowna.

RDCO GIS >

https://www.rdcogis.com/GIS_App_public/index.html

^ Land ownership & Roads Map

MAP (PDF)



LEGEND

 WFN Land Use	 WFN Private	 MOT Highway
 WFN Community Lands	 WFN Street	 MOT Street
	 WFN Unconstructed	

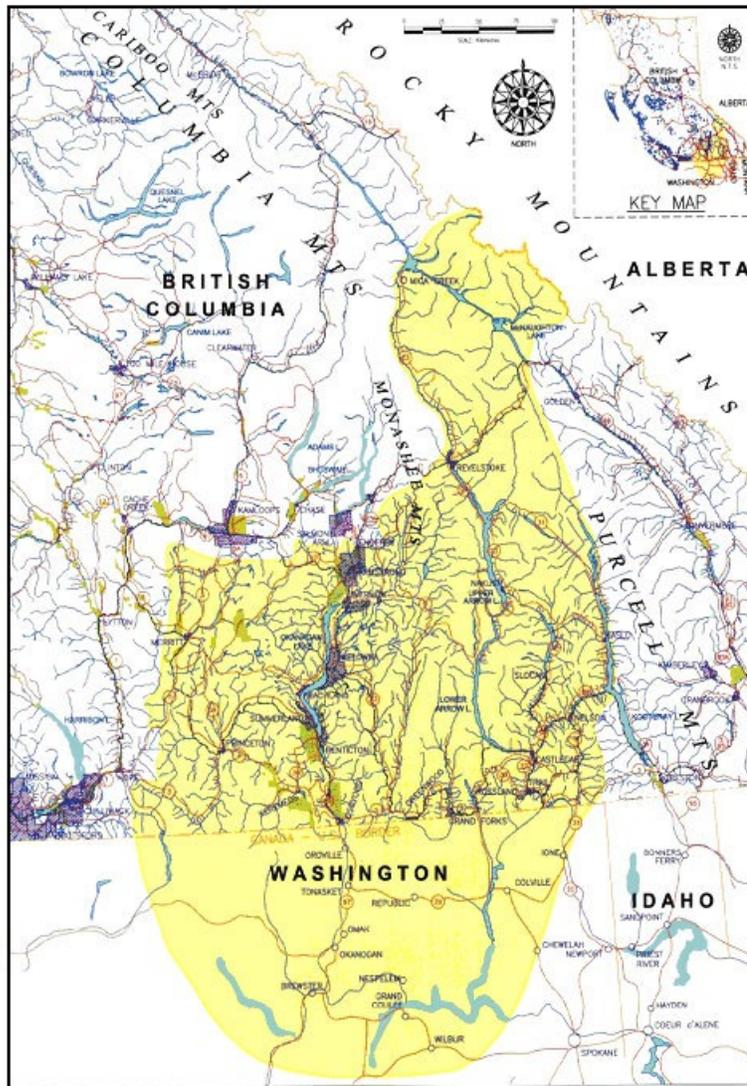
https://www.wfn.ca/docs/wfn_land_ownership_and_roads_map.pdf

^ Okanagan Nation Territory Map

MAP [PDF]

The traditional territory of the syilx (Okanagan) people extends over approximately 69,000 kilometers.

The northern area of the territory is just north of Revelstoke, B.C; the eastern boundary is near Kootenay Lake; the western boundary extends into the Nicola Valley; and the southern boundary extends down toward Wilbur, Washington.

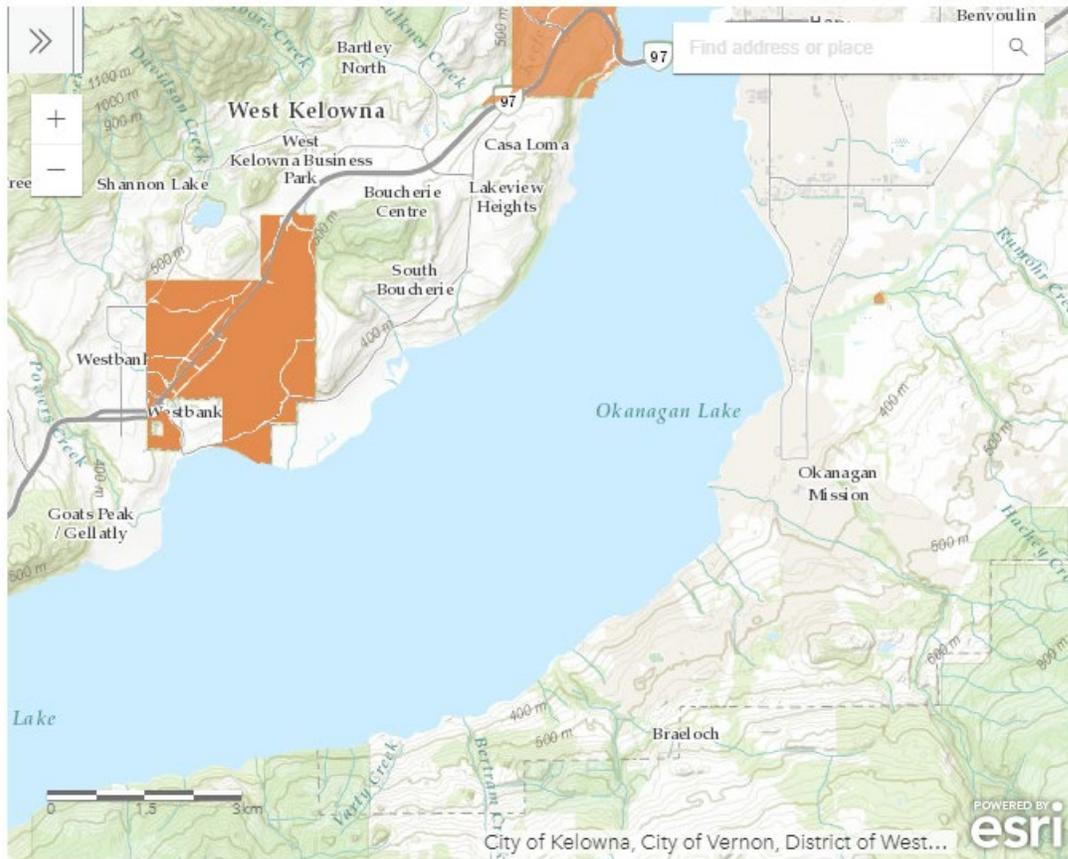


<https://www.wfn.ca/docs/onamap.jpg>

^ Regional Location Map

MAP (PDF)

Community held lands and Certificate of Possession (CP) lands.



https://www.wfn.ca/docs/wfn_regional_location_map.pdf

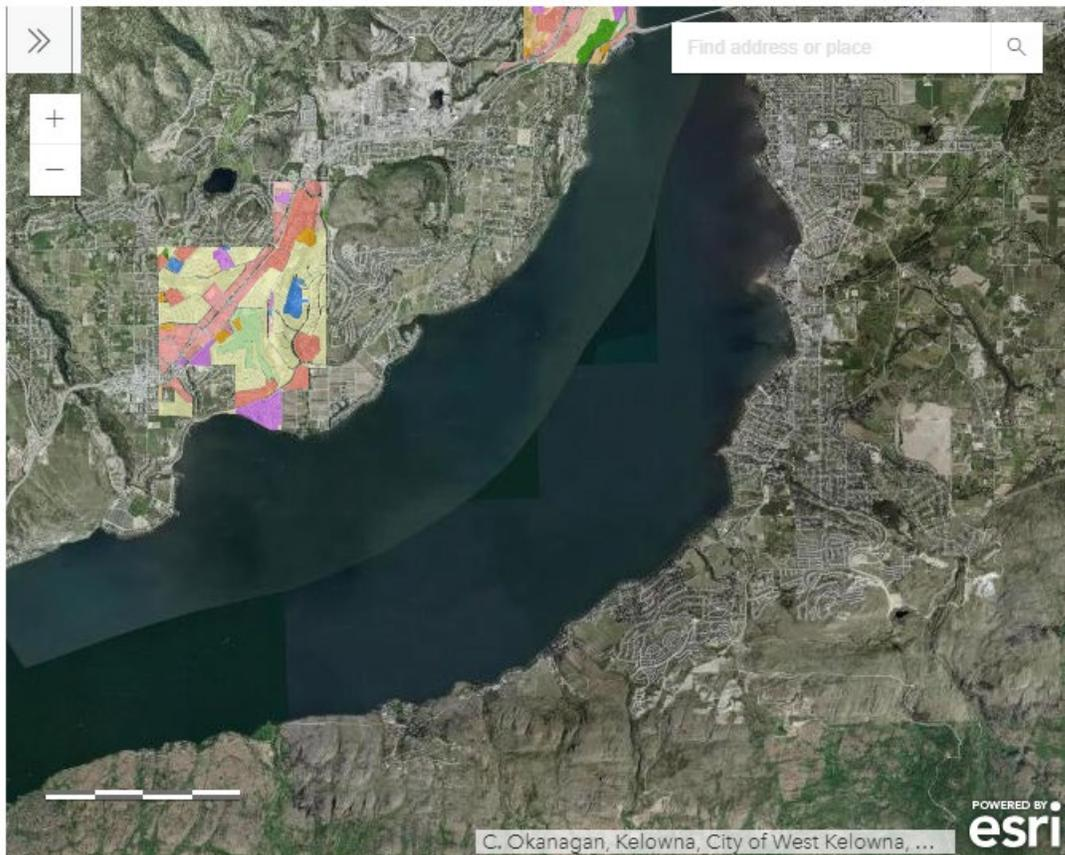
^ Zoning & Land Use Maps

IR 9 ZONING MAP

IR 10 ZONING MAP

LAND USE DESIGNATIONS IR 9

LAND USE DESIGNATIONS IR 10



IR 9 Zoning Map: https://www.wfn.ca/docs/2019zoning_ir9.pdf

IR 9 Land Use Designations: https://www.wfn.ca/docs/2019land_use_designations_ir9.pdf

IR 10 Zoning Map: https://www.wfn.ca/docs/2019_zoning_ir10.pdf

IR 10 Land Use Designations: https://www.wfn.ca/docs/2019_land_use_designations_ir10.pdf

Westbank First Nation provides this site as a public service and for information purposes only. Unauthorized attempts to modify any information stored on this site or utilize this site for other than its intended purposes are prohibited. Westbank First Nation makes no claims or guarantees about the accuracy or currency of the contents of this website and expressly disclaims liability for errors and omissions in its contents.