

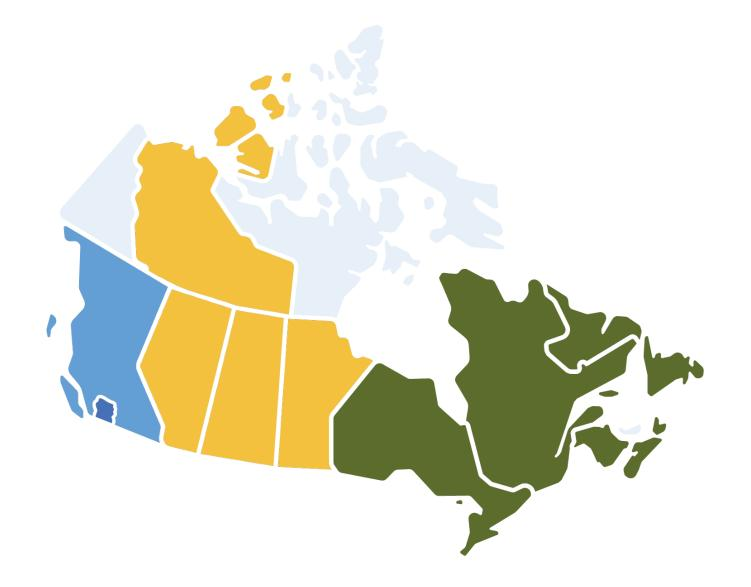




SURVEYING OF FIRST NATION LANDS MANAGED UNDER A LAND CODE

Resource Centre & Surveyor General Branch

Thursday, February 15, 2024 10:00 AM PST / 1:00 PM EST



Welcome



In partnership with





- a brief overview of the Surveyor General Branch (SGB) Guide
- tools and materials that may assist signatory First Nations
- other RC supports



Presenters



Danica Pratt

Natural Resources Canada Senior Land Surveyor






Rob Pinkerton

Survey Advisor





Natural Resources Canada Ressources naturelles Canada

Overview of the Surveyor General Branch Guide



RESOURCE CENTRE SURVEY COURSES

Resource Centre Survey Contracts

Survey Related Links

National and Provincial Signatory Maps

The Survey Process

Research Reports and Land Descriptions

Legacy Projects

The Lands Advisor - Focus on Land Surveys

Scholarships ACLS Foundation Inc.

RC Supports

- Land Survey System: Supporting First Nation Land Governance <u>https://labrc.com/land-descriptions-and-surveys/</u>
- Additional resources for operational and developmental First Nations





Rob Pinkerton

Survey Advisor



Legal Survey Analyst

Resource Centre Assistance

- Help in determining when new surveys are required
- Assistance in the review of historic records or documents
- Preparation or review of a scope of work for surveys
- Any advice that you would like regarding surveys

Survey Process Flowchart

1. Review of Documents	2. Intent of Transaction	3. Preparation of Documents and Project Details		
 Survey Policy Laws Delegated Authorities 	 Review of "Chart A" Review of existing survey plans and records 	 Sketch & Land Status Report Draft Statement of Work (SOW) Project Details (funding source, timeframes) 		
4. Obtain Estimate(s)	5. Hire Surveyor	6. Start of Survey Work		
 Contact surveyor(s) Provide <i>Draft</i> SOW & timeframes Review estimate(s) and select surveyor 	 Confirmation of project expectations (Finalize SOW) Written arrangement/contract Permission to enter the Reserve(s) 	 Surveyor requests survey instructions from SGB Confirmation of timeframes, communication plan, meetings, etc. 		
7. Field Work & Plan Preparation	8. Plan Finalized	9. Land Transaction to be Completed (Registry)		
 Field work completed & boundaries discussed Review & discussion of plan (Written) First Nation Approval of Plan provided 	 Surveyor submits final returns to SGB Plan reviewed by SGB and recorded in CLSR Notification of CLSR # assigned to plan 	 Required documents are executed & submitted for registration to the FNLRS Document registered & transaction is completed 		

Soowahlie First Nation Legacy Project

- Road network survey to align with constructed roads
- Parcel surveys completed to reflect existing occupation





Question & Discussion



Summary

Overview of the Surveyor General Branch (SGB) Guide Tools and materials that may assist signatory First Nations

RC supports

2024 LABRC Event Schedule







Learning Tools & Support

Workshops & Webinars

Online Courses

Knowledge Paths Tool

Land Governance Manual

Knowledge Repository

Direct Community Support (1:1)





Training, Mentorship &

Professional Development

Community of Practice & Support



Framework Agreement Signatory First Nations across Canada

As of January 17, 2024

Total Signatories	209		
Operational	112		
Developmental - Active	47		
Developmental – Inactive	46		
Self Governing	4		

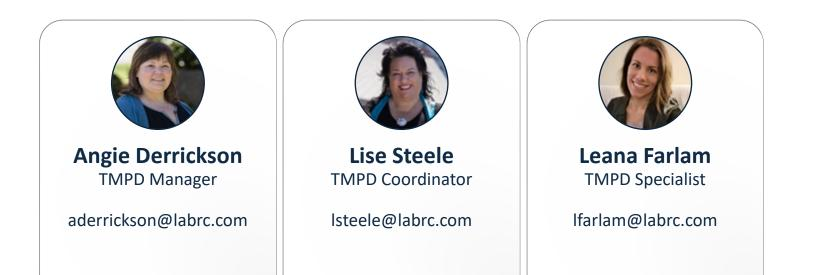
	About the LABRC 🗸	Signatory First Nations 🗸	Framework Agreement 🗸	Training, Support & Resources 🗸	Events 🗸	News & Media 🗸	Contact Us
	Lands Advisory Board 💙		X ADR				Second Street
	Resource Centre (RC) >	RC Board	100 0 100				Alten .
	Our History	RC Staff	Employmen	t Opportunities			
		Employment Opportunities			ALL.		and the second s
and a	1. N	RC Reports		1 A			

THANK YOU









🕀 labrc.cor



facebook/FNLMRC



