



# First Nation Land Registry System: FNLRS Skills Training Workshop

Regional Sessions April/May 2023







facebook/FNLMRC





# Workshop Overview

First Nation Lands & Interests On-Reserve

First Nation Land Registry System (FNLRS) Login into Citrix

Reports & Searches

Initiating Application for Registration

Print, Save & Export

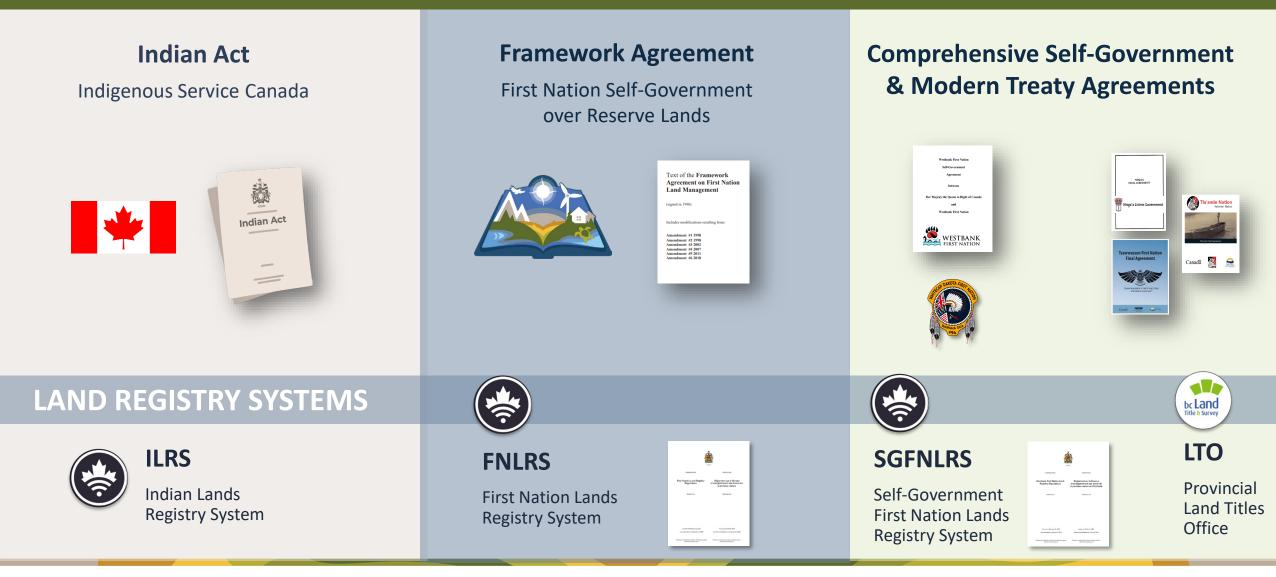
Proposed First Nation National Land Registry



Training, Mentorship & **I** Professional Development



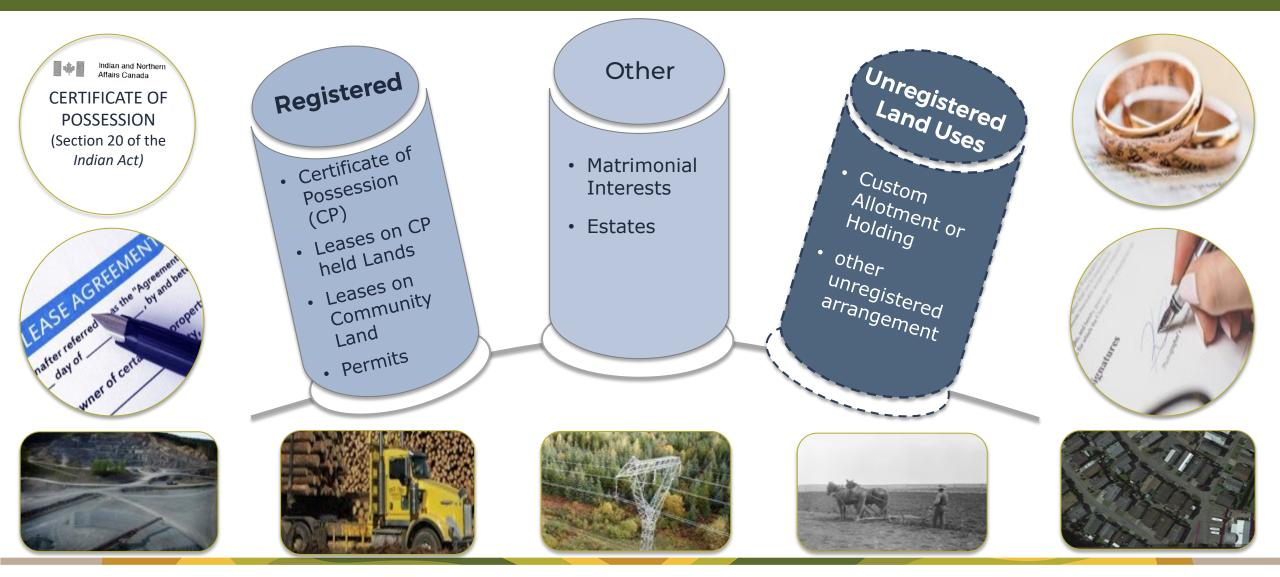
## **Overview of Indian Reserves & Jurisdiction**







### Indian Act Bylaws and Interests





#### First Nations Gazette

### Framework Agreement Land Governance Powers





Land codes approved by community members serve as a foundation for lands governance.



First Nations can make decisions regarding land development, conservation, residential and commercial development, and areas protected for traditional purposes.



First Nations can also decide upon land use planning, laws, and lands records systems without oversight or approval of the federal government.



Land codes driven by community members replace the federal Indian Act Land System.



Training, Mentorship & Professional Development



### Framework Agreement Land Governance Powers

## THE FRAMEWORK AGREEMENT IS WORKING

#### <u>1 IN 3</u>

Approximately 1 in 3 First Nations across Canada are either already implementing a land code, developing one or are wanting to get started with the process

#### <u>> 10,000</u>

- > Over 10,000 employment opportunities, on and off reserve
- > The unemployment rate, in many signatory communities, has dropped considerably
- Numerous training and apprenticeship opportunities have been created, providing for more skilled workforce

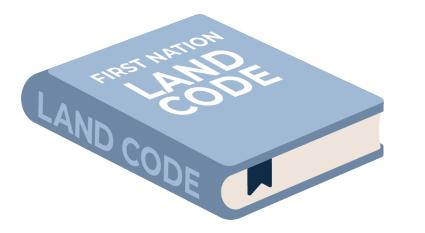
#### \$1.4 Billion: COST BENEFIT ANALYSIS

- > 2016 Partial Benefit-Cost Study done by KPMG
- Using case studies, KPMG sought to quantify the economic role and impact of the Framework Agreement on First Nations with land codes
- Results confirmed the Framework Agreement generates a positive net return to Canada of between \$270 million and \$1.4 billion





### First Nation Land Codes:

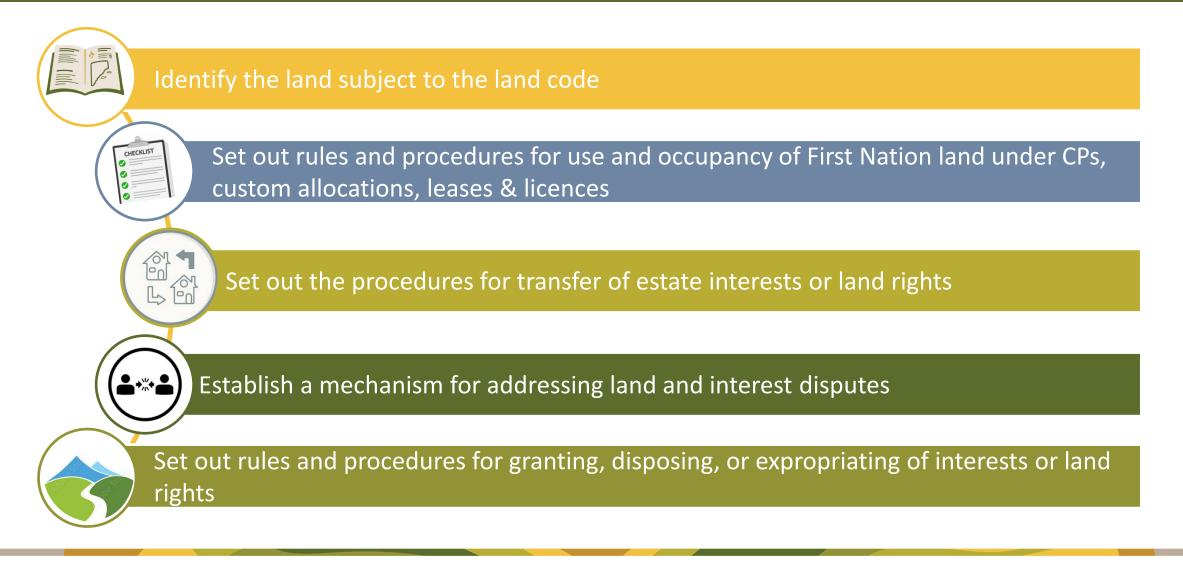


- are an important recognition of First Nation self-government
- set a higher standard for accountability and transparency
- provide great flexibility for codifying different practices and land tenure
- Contribute to building better governments





### Land Codes







### Examples of First Nation Land Laws





First Nations Gazette

### Third Party Interests and the Framework Agreement

Interests existing at the time he land code comes into force, continue according to terms and conditions.

If an interest has not been granted on designated lands, the First Nation is not restricted by the terms of the designation.



and Building permit

Existing rights of locatees in possession of First Nation land (issued under Indian Act) to transfer, lease and share in natural resource revenues are defined in the land code

New interests, land rights or licences will only be acquired or granted in accordance with the land code.



& Terms Conditions



#### Interests on First Nation Lands

Community held interests only

**First Nation Lands** 

Member held interest only (where applicable) Allocation of Lands

> Lease, Sublease, Mortgage

All interests can be held by FN, Member or Non-Member

Licence, Permit, Easement Can apply over all lands



Training, Mentorship & Professional Development



## Types of Interests on First Nation Lands

#### Community Lands

Community uses, unique interest to a particular First Nation

 e.g., FN offices, halls, schools, band-owned housing, protected areas, infrastructure, cemetery, FN owned businesses

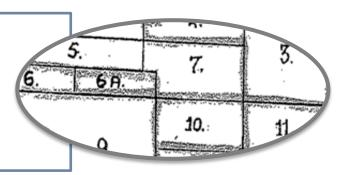
#### Allocation of Land to Members

- Individual First Nation Member Interests or other form of permanent interest for members, may include creation of additional interests like cottage or residential agreements, or leases etc.
- Could also be commercial leases where a third-party has been granted use by an individual interest holder

#### Traditional, Custom or Family Holding

- An original allocation or compounded heirs
- The use may have been granted orally in the past and may have only been identified through a rough sketch or old metes or bounds description that may have been incorrect
- longstanding custom allocations issues may need to be resolved









### Types of Interests on First Nation Lands (cont.)

#### Lease

Lease Agreements for commercial/retail space, typically non-Member or third party interests, e.g. offices rented to third party institutions, churches, healing lodges, recreational uses, post offices, etc.

#### Licence

- Any right of use or occupation of that Land, other than an Interest in the Land
- Granted for natural resources such as timber, sand, gravel etc.

#### Permit, Easement or Right of Way

e.g. utilities, roads, access











## What types of interests do you have in your community?

Member & Individual	Residential, cottage, agricultural, commercial
FN/Community Owned Entities	Administrative offices, public works garages, firehall, community hall, daycare, schools, health centre, retirement homes, FN-owned housing units, wildlife (flora & fauna protected and conservation areas), water treatment plant, landfill & transfer stations, recreational facilities & parks, powwow & cultural sites, cemetery, FN owned business (VLT, service stations, tent & trailer parks, farming & agricultural)
Leases	Commercial, industrial & residential developments, agricultural, advertising/billboards, third party utilities, communications & transmission lines
Licences & Permits	Agricultural, advertising/billboards, dock slips. water lots, oil & gas, gas pipelines, telecommunication towers, camping permit, film production, parking, special occasion permits, fishing & hunting permits
Roads & Infrastructure	Roads, access roads, drainage ditches, dykes, flooding & flood easements, utilities, transmission lines





There are some interests that may require special considerations for registering or recording in FNLRS





#### Wills & Estates

- Remain under the *Indian Act*
- Land Code First Nations interaction will be through registration of estates transfers
- Wills are not required to be registered in the FNLRS, any that are submitted will automatically be redacted



**Indigenous Services Canada (ISC)** 

**Crown-Indigenous Relations and Northern Affairs Canada (CIRNAC)** 

- Estate services for First Nations <u>https://www.sac-isc.gc.ca/eng/1100100032357/1581866877231</u>
- Administering an Indian Act Estate –
   General Information for Administrators https://www.sac-isc.gc.ca/eng/1476815262545/1581869354739
- Indian Estates Regulations
  https://www.laws-lois.justice.gc.ca/eng/regulations/C.R.C., \_c.\_954/index.html
- Indian Lands Registration Manual https://www.sac-isc.gc.ca/eng/1100100034806/1611945250586#a08-2





Contacting the First Nation Land Governance Office or accessing the ILRS/FNLRS/SGFNLRS Public Site can be used to research information such as:

Surveys	Appraisals	Real Estate	Legal
<ul> <li>Copy of Surveys</li> <li>Land Status Report</li> <li>Request for Subdivision, Easements, R/W</li> <li>Permission to conduct survey</li> </ul>	<ul> <li>Market Value</li> <li>Land Description</li> <li>Acres / Hectares</li> <li>Rent reviews</li> <li>Mortgaging</li> </ul>	<ul> <li>Location of Lands</li> <li>Ownership</li> <li>Land Purpose</li> <li>Land Value</li> <li>Services &amp; Fees</li> <li>Property Taxes</li> </ul>	<ul> <li>First Nation Laws</li> <li>Registration of Interests</li> <li>Matrimonial Real Property</li> <li>Wills &amp; Estates</li> </ul>





### Registration of Interests on First Nation Lands

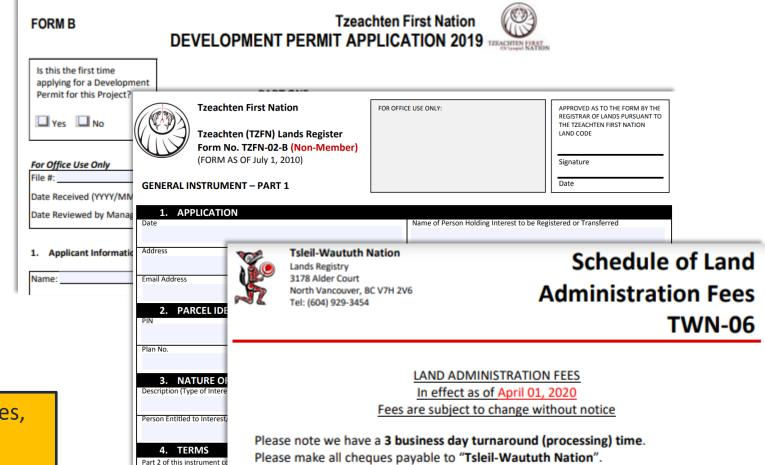
#### Land Development

- Laws, Policies & Procedures
- Development Applications
- Environmental Approvals
- Development Permits & Fees

#### Land Registry

- Land Code, Laws, Policy & Procedure
- Land Survey and Subdivision
- Land Registry Forms
- Registration Fees

Each First Nation will have their own processes, it is important to contact the appropriate First Nation Land Governance Office

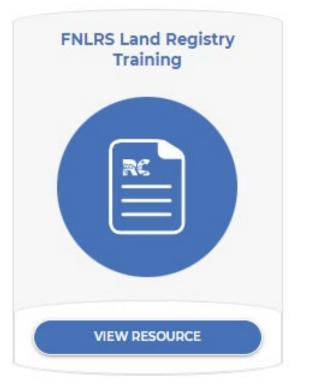


Item	Fee	GST	Total
Lease	\$285.71	\$14.29	\$300.00
Sublease	\$285.71	\$14.29	\$300.00
Assignment of Lease	\$285.71	\$14.29	\$300.00
Assignment of Sublease	\$285.71	\$14.29	\$300.00
Mortgage	\$285.71	\$14.29	\$300.00
Assignment of Rents	\$285.71	\$14.29	\$300.00
Assignment of Mortgage	\$285.71	\$14.29	\$300.00





### First Nation Land Registry Direct Community Support (1:1)



#### **First Nation Land Registry**

- Review of Land Code authorities granting of interests
- Draft Land Registry Policy & Procedures review of registration statistics
- Land Registry Forms and Checklists focused on priority registrations

#### FNLRS Land Registry – hands on training session(s)

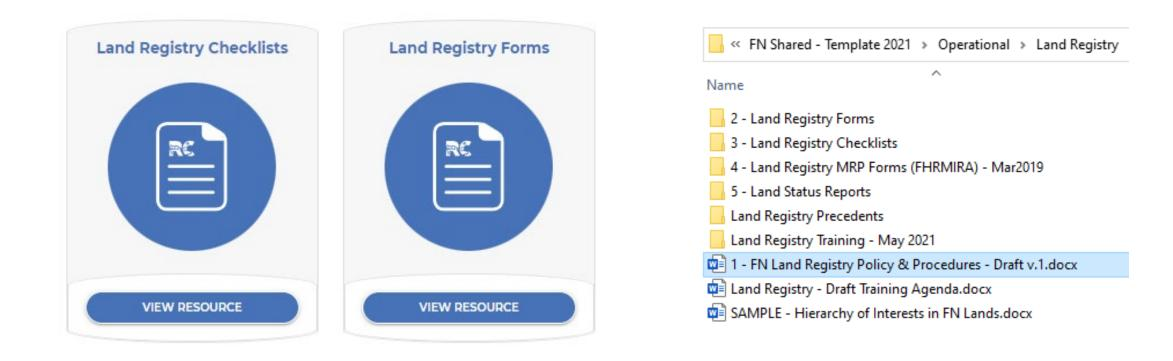
- CITRIX Fundamentals (access, login, FNLR user guide)
- Set Up User Preferences & Home Page
- Generating Reports, Land & Instrument Searches, Evidence of Title
- Export electronic lands inventory active interests and evidence of title
- Review Initiate application & upload file procedures







### First Nation Land Registry Online Resources









### Land Registry Systems

#### Acquiring an Interest in First Nation Land

- In accordance with First Nation's Land Code
- Has proper approvals required under Land Code
- Submitted to the First Nation for registration in the First Nation Land Registry System (FNLRS)

#### **First Nation Land Governance Office**

- Contact the First Nation for applicable Laws, Policy and Procedure (Forms, Checklists, Fees, etc.)
- Each First Nation will have their own processes for proposed developments and registration of interests

#### **ILRS-FNLRS-SGFNLRS** Public Registries

 maintained by Canada and accessed online <u>https://services.aadnc-aandc.gc.ca/ILRS\_Public/home/home.aspx</u>



MENU	~							
Home	Search Inst	ruments	Search Evidence of Title	Search Land	Tables	Reports	5	
ndian	lands	Pogist	ny System (II DS	Contact Us	<b>Q</b> el	RIP/CLSS	🛛 Help	Logout
Velcome t	o the ILRS/FN	ILRS/SGFNL	<b>ry System (ILRS</b> RS Public Registries. To star ain Menu. For more informa	) t a search, click the	Search	Instrumer	nts, Search	Evidence



Μ

D

#### First Nation Land Registry System

#### First Nation Land Registry Regulations (FNLRR)



Canada to establish a register to record interests on-reserve



Regulation set out rules for the registration or recording of documents



Only applies to First Nations with a Land Code in force





# First Nation Land Register





The FNLRS is administered by Government of Canada and is located in Ottawa



The system is entirely electronic and does not contain the actual physical documents



Applications are submitted to the Registry through a secure website



# FNLRS Public Registry

							<u>Français</u>
*	Government of Canada	Gouvernement du Canada	t		Search Car	nada.ca	Q
MENU ·	<b>~</b>						
	_						
Home							
						🔀 Contact Us	eRIP/CLSS
Indian	Lands Rea	gistry Syst	em (ILRS)				
				Lands under the First Nation Lar jistry established according to it:			
		Email A	ddress:				
		angied	errickson@me.com				
		Passwo	ord:				
				Log In			
			Create an Account	Recover Password	1		
Report a p	problem on this page	e				C Share	e this page

https://services.aadncaandc.gc.ca/ILRS\_Public/

## **CITRIX Access Portal**



Government of Canada	First Nation Land Registry System (FNLRS)
FIRST NATIONS LAND MANACEMENT RESOURCE CENTRE	CITRIX ACCESS FORM
APPLICANT	

To be completed by persons that require special access to the FNLRS via Citrix:

Applicant already has a Citrix account and some level of access to ILRS, FNLRS, or SGFNLRS. If checked, provide the email associated with your Citrix account:

The following should only be information related to your Company/Organization/Band Office. No personal information should be entered on this form.

Business Name	
Business Address	
Applicant Name	Title
Business Email	Business Phone
Date	Signature

- Read-Access (Redacted) Allows user to; search for and view instrument records, run reports, and view and download documents where personal and sensitive information has been redacted
- Read Access (Protected-B) Same access as above plus, allows user to search for and view instrument records, run reports, and view and download un-redacted Protected-B documents. Requires applicant to coordinate with First Nation to complete the "First Nation Approval" section below
- Write-Access/Initiate Same access as above plus, allows user to create new instrument records and progress them to the initiated stage by entering data and uploading documents. Requires applicant to coordinate with First Nation to complete the "First Nation Approval" section
- CITRIX FNLRS Training All First Nation users should have access for capacity-building sessions (HQ/RC)

Note: If Applicant does not need access to the above options, they can create their own account to access reports and searches through the ILRS Public Site: http://services.aadnc-aandc.gc.ca/ILRS\_Public

#### FIRST NATION APPROVALS

Special access to FNLRS requires approval from a First Nation that has lands managed under the FNLM act. Applicants may not approve their own access. First Nation Name Address Approver Name Title Office Email Office Phone Date Signature 📟 SUBMIT TO

#### ISC/CIRNAC - IT Service Desk Toll Free 1-866-795-6465 sti-its@sac-isc.ec.ca\_cc: SoutienSystemeTerres-LandsSystemSupport@sac-isc.ec.ca: E-mail Angie Derrickson@labrc.com

#### IT Service Desk

Monday through Friday, 7 AM to 8 PM EST

Toll free 866-795-6465

NCR and region

819-953-4263

@ E-Mail

aadnc.sti-its.aandc@canada.ca

# **CITRIX Technical Requirements**





Minimum System Configuration Windows 10, High-speed internet, HTML5 browser



Citrix Workspace App Full Version (PC) & Light Versions (web)



Limitations (printing, access to local drive)



Access Portal Users Guide https://pa-ap.sac-isc.gc.ca/logon/LogonPoint/Guide2FA\_v1.pdf

# Overview of Logging into CITRIX







Enter your LAN account username and Submit, you will automatically receive an OTP code via "email"



Copy, paste and submit OTP Code



Then enter your LAN password



Takes you to the Citrix StoreFront, showing the Virtual Applications



Double Click "ILRS"

**OTP** Guidance

Please read if you are using an OTP (One-Time Password) code as a second authentication factor.

#### **OTP Procedure**

When logging on with an OTP code, you will see 4 screens. At each step you will :

1. Accept the End User License Agreement (EULA)

2. Enter your LAN account username

3. Enter your OTP code (sent by e-mail) \*

4. Enter your LAN account password

If you enter the OTP code incorrectly, you will be prompted to enter a new OTP code. Do not re-enter the same code a second time, it will not work. You will receive a new OTP code in your email. Please ensure you refresh your inbox to obtain the latest code.

\* We highly recommended that you <u>copy and paste</u> the OTP code in the login screen to avoid typos, whenever possible.

# Logging into CITRIX



## ACCESS PORTAL

#### **Government of Canada - Expectations of Acceptable Use**

By using Government of Canada electronic networks and devices, authorized individuals agree to the terms and conditions set out by legislation, and relevant Treasury Board policies and departmental documentation governing the use of Government of Canada electronic networks and devices.

Authorized users of Government of Canada electronic networks and devices are expected to:

- · Use Government of Canada electronic networks and devices in a responsible and informed way
- Understand the obligations of expected behaviour outlined in the Values and Ethics Code for the Public Sector and the departmental code of conduct, which apply at all times when using Government of Canada and external Web 2.0 tools and services
- Take precautions to protect electronic network and device passwords and accounts from unauthorized access and

I have read and accept the conditions

<sup>(1)</sup> OTP Guidance • Contact us • Password Policy • Guide • FR

 $\Box\Box$ VIRTUAL APPLICATIONS

\_

Canada

×

#### https://adf2016prod1.intra.pri/ - ILRS - ILRS - Internet Explorer Aboriginal Affairs and Northern Development Canada Affaires autochtones et First Nation Land Register www.aadnc-aandc.gc.ca Contact Us aadnc-aandc.gc.ca eRIP/CLSS Help Francai Welcome Angie Derrickson Please read and acknowledge the Privacy Notice and Acceptable Use Policy below before proceeding into the Lands Registry System PRIVACY NOTICE By entering this system, I acknowledge the following: • I understand that all personal information I provide in this system is protected under the Privacy Act. By agreeing to the terms of this Notice and Policy, I understand I am contributing the following personal information: ILRS ILRS - Training ILRS - Training Public Access Public Access have logged off or disconnected.) Public Access purposes: keepina. other problems using the system. service. ACCEPTABLE USE POLICY I also agree to abide by the following Acceptable Use Policy: $\times$ . The AANDC Land Registry is for authorized business use only confidential information in the system. be cached on the workstation and accessed by unauthorized individuals. USER INFORMAT Last Login Date Last Login Time January 11, 2022 7:46:51 PM Cancel Accept Date Modified: 2011-10-05

• My contact information, that I enter and update myself, that will be visible to other users of the system. · Audit Trail information on my activities on the system, which is automatically collected on all system actions, and visible to the system manager and other administrators of the system · Session cookies may be stored on my workstation to enable the secure service to recognize me throughout the course of a particular session. These cookies are no longer used after my session is complete (i.e., I

I understand that any personal information collected through these means will be used only for the following

- To comply with basic records and information management policies of the department for effective record
- . To provide support to me and other participants on the system in the case that we encounter technical or
- . To enable the project administrator to moderate work processes and monitor for inappropriate use of the

I understand that all information I provide through my contributions to the AANDC Land Registry will be stored on an INAC server and the records will become the property of AANDC. The records will be managed according to departmental information management policies. This includes all applicable Privacy and Access to Information legislation. The records will be retained for the life of the Registry.

- The system may be accessed by authorized participants only.
- · Participants will protect and not share their credentials (user ID, password, etc.) with others or allow records of their credentials to be viewed by unauthorized individuals.
- · Information registered in the system is public information. Participants agree to not enter private or
- · Participants will protect and manage information obtained from the system to prevent unauthorized use.
- · Participants will access the service from personal or organizational workstations that are not intended for public use. This is intended to reduce the likelihood that user credentials or other sensitive information could



Virtual Applications

All (6) Categories 👻



C ILRS Starting... More information

Services aux

Indigenous Services Autochtones Canada Canada

IT Service Desk 🗠 866-795-6465 sti-its@sac-isc.gc.ca

Relations Couronne-Autochtones et Affaires du Nord Canada

Crown-Indigenous Relations and Northern Affairs Canada

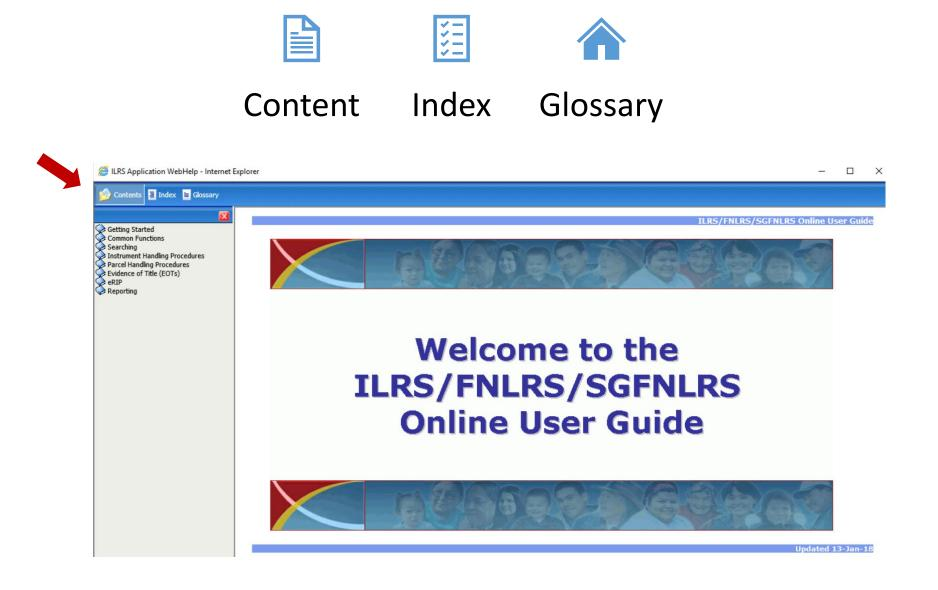


# FNLRS Menus & Tabs



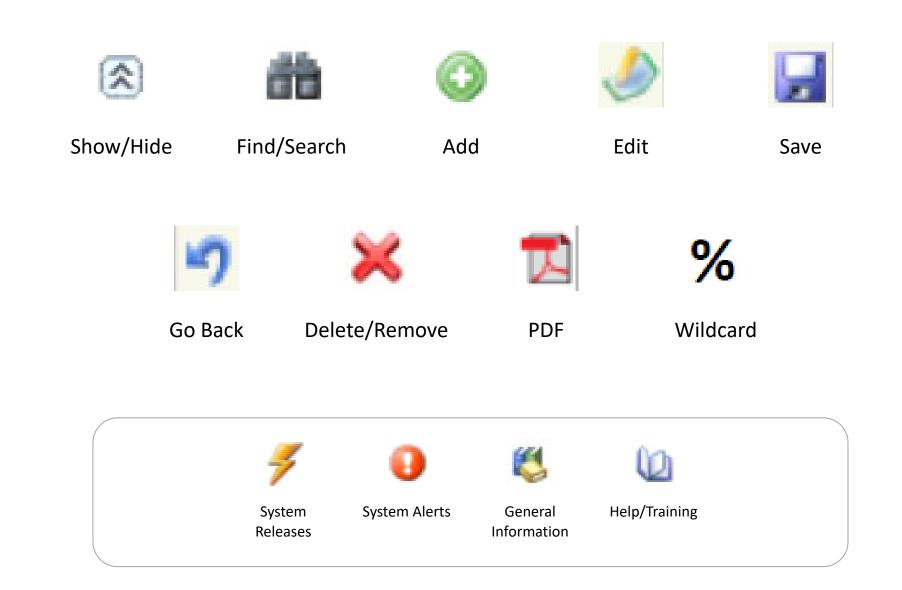
# First Nation Land Registry User Guide





## FNLRS System Icons







# Exploring the Home Page

HOME INSTRUMENTS EOT LAND REPORTS ANGLE DERRICKSON SYSTEM MAINTENANCE	
MY SAVED SEARCHES	sноw 🔂
SYSTEM MESSAGES	sноw 😫
MY INBOX	HIDE 🔀
INBOX (Home Band)	HIDE S

MY INBOX						HIDE 🔯			
<u>Registration</u> Number	Туре	<u>System Create</u> Date	<u>Status</u>	Land Affected/L	egal Description				
<b>4024</b> 560	Mortgage	2016-03-04	Registered	33 RGE 5 W3M	THE NE 1/4 SEC 3				HIDE
4024559	Lease	2016-03-04	Registered	33 RGE 5 W3M	Registration	Instrument Type	System Create Date	Status	Land Affected/Legal Description
4024542	Relinquishment Transfer	2016-03-04	Registered	LOT 91 WITHIN 33 RGE 5 W3M LOT 43-1-1	4024560	Mortgage	2016-03-04	Registered	LOT 91 WITHIN THE NE 1/4 SEC 30 TWP 33 RGE 5 W3M
020301	Transier	2010 05 01	Registered	201 45 1 1	4024559	Lease	2016-03-04	Registered	LOT 91 WITHIN THE NE 1/4 SEC 30 TWP 33 RGE 5 W3M
					4024542	Relinquishment	2016-03-04	Registered	LOT 91 WITHIN THE NE 1/4 SEC 30 TWP 33 RGE 5 W3M
					5020581	Transfer	2016-03-01	Registered	LOT 43-1-1

# Set Up User Preferences

							Edit	Save	Cancel
			 				Luit	Juve	
MY DEF	AULTS								6
Band									
				<b>#</b>					
Provine	e				*Default Re	egistry	*Lang	uage	
			•	-	FNLRS	~	Englis	h	~
му но	ME PAGE PREFER	ENCES							6
Maxim	um Rows				Home Band				
10									甜
	MUNICATION I	NFO							8
	Address								
Franning	Address								
City					Province				
City					Province				
City	Code			]	Province				
	Code			]	Province				
Postal	Code				Province				
Postal					Province				
Postal Email A	Address					ntact			
Postal	Address				Mode of Co	ntact			
Postal Email A	Address					ntact			✓ Cancel



	FRORTO						•		
MY SAVED R	EPORTS								HIDE
AVAILABLE	REPORTS								
Band-Reser	ve								
Information	on Bands a	nd Res	serves.						
	-								
-	Possessor					Instrument	-		
Information Reserve.	on EOTs an	d Lawi	tul Poss	essors by B	and or	Detailed inf	ormation on In	struments.	
Online Activ	vity Report					Parcel Abst	tract Report		
	e status and dications for					Parcel Abst	ract Report		
Reserve Ge	neral Abstra	act							
List of histo	rical/current	Instru	uments	by Reserve.					

#### **Generating Reports**



- 1. How many reserves are listed on your **Band-Reserve** report?
- 2. What **activities** took place on your Lands this year? **Hint:** Activity Report
- 3. Search **Reserve General** Abstract Report, what is the registration number for Land Code?
- 4. What are the top 5 transaction over the last **5 years**? **Hint:** Instrument Report
- 5. Choose a Lot and generated a Parcel Abstract Report



## Instruments

HOME INSTRUMENTS EOT LAND REPORTS ANGIE DERRICKSON SYSTEM MAINTENANCE	
Search Instruments Add Instrument	Add Instrument
SEARCH CRITERIA HIDE 😽	•
Registration Number       Legacy File Number:       Status:         Image: Control of the second secon	
Instrument Type: Purpose	Instrument Type:
Registration Start Date       Registration End Date       Reserve         Image: Construction Start Date       Image: Construction Start Date       Image: Construction Start Date         Image: Construction Start Date       Image: Construction Start Date       Image: Construction Start Date         Image: Construction Start Date       Image: Construction Start Date       Image: Construction Start Date         Image: Construction Start Date       Image: Construction Start Date       Image: Construction Start Date         Image: Construction Start Date       Image: Construction Start Date       Image: Construction Start Date         Image: Construction Start Date       Image: Construction Start Date       Image: Construction Start Date         Image: Construction Start Date       Image: Construction Start Date       Image: Construction Start Date         Image: Construction Start Date       Image: Construction Start Date       Image: Construction Start Date         Image: Construction Start Date       Image: Construction Start Date       Image: Construction Start Date         Image: Construction Start Date       Image: Construction Start Date       Image: Construction Start Date         Image: Construction Start Date       Image: Construction Start Date       Image: Construction Start Date         Image: Construction Start Date       Image: Construction Start Date       Image: Construction Start Date         Image: Constr	220 - Land Code 232 - Land Description Report 221 - Law 014 - Lease
Province Region:	042 - Letter 202 - Letter Of Acknowledgement 091 - (Letter Of Appointment) 090 - Letter Of Undertaking
Band PIN:	063 - (Letters Patent)
Crown Land Legal Description	
ADVANCED SEARCH CRITERIA SHOW SHOW SELECTED CRITERIA HIDE	
Registry:   FNLRS OILRS OSGFNLRS   Include Sub-surface Parcels	
Search Clear Report Save	
SEARCH RESULTS	

#### **Searching Instruments**



- How many Subleases for the purpose of Residential development were registered on your reserve(s) between 2018-01-01 and 2023-01-01?
- 2. How many **letters** are registered on your reserve?
- 3. How many easements are registered on your reserve?



# Evidence of Title (EOT)

но	оме	INSTRUMENTS	EOT	LAND	REPORTS	ANGIE	DERRICKSON	SYSTE	M MAINTENANCE		
Se	arch E	т									
SE	ARCH	CRITERIA									HIDE 🔀
EO	T Nu	mber:			EOT Type:	:	~		Registration Nu	nber:	0
PI	N:						Legal Descri	iption:			0
Ba	nd:						Reserve:				- 
Pla	an Nu	mber:					Plan Type:				<b>v</b> o
Re	gion:					-0	Province:				
	antee Band	-	00		anda (OInd	lividual	Oprovincial/	Torrito	rial Crown 🕓		
La	Band st Na DOE	•			First Nam			Territo	nai Crown 🥥		
		ED SEARCH CR	ITERIA								HIDE S
		ED CRITERIA	Dilrs		ILRS						HIDE 🔀
					_			S	earch Clear	Report	Save
SE	ARCH	RESULTS									П

#### Allotment Band CP-Non Status Certificate of Occupation Certificate of Possession First Nation First Nation Member (Location Ticket) NETI (Notice of Entitlement) OKA

ADVANCED OF ADOLL ODTEDTA

÷

Select Criteria	a Field
EOT Active	
Forward Date	Range
Grantee Quali	fier
Grantor	
Grantor Qualif	fier
Instrument Da	<u>ate Range</u>
Instrument Ty	ype/Code
Interest Type	2
NRCan PIN	
Originator File	e Number
Originator Nai	me
Parcel Status	
Received Date	<u>e Range</u>
Registration D	Date Range
SG/FN Land C	Code

#### **Evidence of Title (EOT)**



- 1. How many **Certificates of Possession** are registered on your reserve?
- 2. Of those number of records how many are **Active**?
- 3. Do you have any active **NETI** on your reserve?



Номе	INSTRUMENT	5 ЕОТ	LAND	REPORTS	ANGIE I	DERRICKSON	SYS	TEM MAINTENANCE		
Search I	Land				•				23	Add Parcel
SEARCH	CRITERIA									HIDE 😽
Reserv	e:				<b>_</b> an_ <b>_</b>	Band:				
					#1 🔾					# 🔾
PIN:						Legal Desci	riptio	n:		0
Plan Ty						Plan Numb				
	/pe.				70		er.	0		
NRCan	PIN:			Parcel Sta	_			Registration Nu	ımber:	
			$\bigcirc$			~	]			$\bigcirc$
Legacy	File Number			Region			_	Province:		
			$\bigcirc$			~	]			✔ ۞
Parcel	Туре:				7.0					
				<u> </u>	<ul> <li>O</li> </ul>					
	CED SEARCH C	RITERIA								sноw 🔂
	ED CRITERIA									HIDE 🔀
Regist	ry: •FNLRS	OILRS	OSGF	NLRS						
								Search Clear	Report	Save
SEARCH	I RESULTS									Ш
L										

#### Searching Land



- 1. How many parcels are on your **reserve(s)**?
- How many parcels have the plan type and number?
   Pick a number
- 3. Of those parcels how many are **retired**?
- 4. How many **active** parcels with the parcel type of **sub-pin** are within your reserve?



## Parcel Details

HOME INSTRUMENT	S EOT LAND	REPORTS	ANGIE DERRICKSON	SYSTEM MAINTE	NANCE					
Search Land Parcel Details ×										
SEARCH CRITERIA										
ADVANCED SEARCH CRITERIA SHOW										
SELECTED CRITERIA							HIDE 😵			
Registry:  FNLRS	OILRS OSGEN	LRS								
Bands: 371 - Musk	oday First Nation	×								
Legal Description:	Lot 1 🔀									
				Search	Clear	Report	Save			
SEARCH RESULTS				PRINT	II EXPORT	( 2 RECOR	DS OF 2			
Additional and a second s	Diam	Reserve			PIN	NRCa	n PIN			
Legal Description	<u>Plan</u>	Contract Property and a second s	06555 - MUSKODAY FIRST NATION							
Legal Description LOT 1	CLSR 73625	06555 -	MUSKODAY FIRST NA	TION	60252516	6 1120	780			

# Parcel Details (cont.)

Français		eR	eRIP/CLSS H		Help	lelp Contact Us		5 i	adnc-a	aandc.g	c.gc.ca		
	INSTRU	IENTS	EOT	LAND	REPORTS	ANGI		KSON	SYSTEM P	AINTEN	ANCE		
Search La	nd Pa	rcel Det	ails X									1	Add P
									Aba	tract Re		- dia	Dele
								_	ADS	tract Re	eport	Edit	Dele
PARCEL D	DETAILS	5											HI
PIN					Registry					resolve	ed		
60001016	55				FNLRS				No	)			
Status					Parcel T	ype							
Active					Surface		-						
Reserve							Provi						
06555 - 1		DAY FI	RST N/	ATION			SASK	ATCHE					
Plan Num	iber				Plan Typ					RCan PI	N		
55574					Canada	Lands S	urveys I	Record	11	.02607	144		
										L			
Legal De	scriptio	on											
LOT 1 Legal De	script	ion Hie	story										
	.scipt		SLUI Y										
Legal Deg	scriptio	n		an Numb	er	Plan Ty	ne	Modifi	ed By		M	odified D	ate
Legal De	scriptio	n	Pla	an Numb	er	Plan Ty	pe	Modifi		010		odified D	
Legal Des	scriptio	n	Pla	an Numb 170	er	Plan Ty	pe		ed By ERSION 2	010		odified D 010-11-1	.8
		n	Pla		er	Plan Ty		CONV		010			
DATES	Date	n	Pla		er	Plan Ty	Entry		ERSION 2	010			.8
DATES Created I	Date 06	n	Pla		ber	Plan Ty	Entry 1900	CONVI Date	ERSION 2	010			.8
DATES Created I 1962-11-	Date 06 Date	n	Pla		ver	Plan Ty	Entry 1900 Modif	Date 12-01	ERSION 2		20	010-11-1	.8 HI
DATES Created I 1962-11- Modified	Date 06 Date 25	n	Pla		er	Plan Ty	Entry 1900 Modif	Date 12-01	ERSION 2		20	010-11-1	.8 HI
DATES Created I 1962-11- Modified 2009-08- PIN HIER	Date 06 Date 25 ARCHY	on	Pla		er	Plan Ty	Entry 1900 Modif	Date 12-01	ERSION 2		20	010-11-1	.8 HI
DATES Created I 1962-11- Modified 2009-08-	Date 06 Date 25 ARCHY	n	Pla	170	per gal Descri		Entry 1900 Modif	Date 12-01	ERSION 2	.RS DES	20	010-11-1 SJAC_FN	.8 HI
DATES Created I 1962-11- Modified 2009-08- PIN HIER Root PIN	Date 06 Date 25 ARCHY	n	Pla	Lec		ption	Entry 1900 Modif DESR	CONVI Date -12-01 fied By OCHER	SJAC_FNI	.RS DES Type	ROCHER	010-11-1 SJAC_FN	LRS HII
DATES Created I 1962-11- Modified 2009-08- PIN HIER Root PIN PIN	Date -06 Date -25 ARCHY I(5)		Pla	Lec	jal Descri	ption	Entry 1900 Modif DESR	CONVI Date -12-01 fied By OCHER	SJAC_FNI	.RS DES Type	ROCHER	SJAC_FN	LRS HII
DATES Created I 1962-11- Modified 2009-08- PIN HIER Root PIN PIN 6020055	Date -06 Date -25 ARCHY I(5)		Pla	Lec	jal Descri	ption 9 47A RC	Entry 1900 Modif DESR	CONVI Date -12-01 fied By OCHER	SJAC_FNI	.RS DES Type e	ROCHER	SJAC_FN	LRS HII
DATES Created I 1962-11- Modified 2009-08- PIN HIER Root PIN 6020055 Former I	Date -06 Date -25 ARCHY I(5) 		Pla	Leg Leg	gal Descri C 16 TWF	ption 9 47A RG ption	Entry 1900 Modif DESR	CONVI Date -12-01 fied By OCHER	SJAC_FNI Parcel	RS DES Type e Type	ROCHER: Reserve	SJAC_FN	8 HII LRS HII I Status d
DATES Created I 1962-11- Modified 2009-08- PIN HIER Root PIN 6020055 Former I PIN	Date -06 Date -25 ARCHY I(5) 		Pla	Leg Leg	gal Descri C 16 TWF gal Descri	ption 9 47A RG ption	Entry 1900 Modif DESR	CONVI Date -12-01 fied By OCHER	SJAC_FNI Parcel Parcel Parcel	RS DES Type e Type	ROCHER: Reserve 06555 Reserve	SJAC_FN Parce Retire	8 HII LRS HII I Status d
DATES Created I 1962-11- Modified 2009-08- PIN HIER Root PIN 6020055 Former I PIN 6020055	Date -06 Date -25 ARCHY I(5) 		Pla	Leg Leg	gal Descri C 16 TWF gal Descri	ption 9 47A RG ption	Entry 1900 Modif DESR	CONVI Date -12-01 fied By OCHER	SJAC_FNI Parcel Parcel Parcel	RS DES Type e Type	ROCHER: Reserve 06555 Reserve	SJAC_FN Parce Retire	8 HI LRS HI I Status d
DATES Created I 1962-11- Modified 2009-08- PIN HIER Root PIN 6020055 Former I PIN 6020055	Date 06 Date 25 ARCHY I(s) 47 PIN(s) 47 I PIN(s)	)	Pla P3	Leg Leg	gal Descri C 16 TWF gal Descri	ption 9 47A RG ption	Entry 1900 Modif DESR	CONVI Date -12-01 fied By OCHER	SJAC_FNI Parcel Parcel Parcel	RS DES Type e Type	ROCHER: Reserve 06555 Reserve	SJAC_FN Parce Retire	8 HII LRS HII I Status d
DATES Created I 1962-11- Modified 2009-08- PIN HIER Root PIN 6020055 Former I PIN 6020055 Forward REFEREN	Date 06 Date 25 ARCHY I(s) 47 PIN(s) 47 I PIN(s) CED IN:	)	Pla P3		gal Descri C 16 TWF gal Descri C 16 TWF	ption 9 47A RG ption	Entry 1900 Modif DESR	CONVI Date -12-01 fied By OCHER 2M	SJAC_FNI Parcel Surfac	RS DES Type e Type e	ROCHER Reserve 06555 Reserve 06555	SJAC_FN Parce Retire Parce Retire	8 HII LRS HII I Status d I Status d
DATES Created I 1962-11- Modified 2009-08- PIN HIER Root PIN PIN 6020055 Former I PIN 6020055 Formard	Date 06 Date 25 ARCHY I(s) 47 PIN(s) 47 I PIN(s) CED IN:	) STRUMI	Pla P3	Leg Leg	gal Descri C 16 TWF gal Descri C 16 TWF	ption 9 47A RG 9 47A RG	Entry 1900 Modif DESR	CONVI Date -12-01 fied By OCHER 2M	SJAC_FNI Parcel Parcel Parcel	RS DES Type e Type e	ROCHER: Reserve 06555 Reserve	SJAC_FN Parce Retire	8 HII LRS HII I Status d I Status d
DATES Created I 1962-11- Modified 2009-08- PIN HIER Root PIN 6020055 Former I PIN 6020055 Formard REFEREN Registrat	Date 06 Date 25 ARCHY I(5) 47 PIN(5) 47 PIN(5) CED INS cion	) STRUM Instru Type	Pla P3	Leo SE	gal Descri C 16 TWF gal Descri C 16 TWF	ption 9 47A RG 9 47A RG ument	Entry 1900 Modif DESR	CONVI Date -12-01 fied By OCHER 2M 2M	SJAC_FNI Parcel Surfac	RS DES Type e Type e	ROCHER Reserve 06555 Reserve 06555	SJAC_FN Parce Retire Parce Retire	8 HII LRS HII I Status d I Status d HII Date

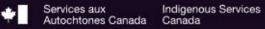
#### **Final Exercise**


Search by registration number 4020123

Click Legal Description UNIT 91 WITHIN LOT 79-17-1

- 1. Name of First Nation Reserve Lands?
- 2. What is the PIN # ?
- 3. What is the Sublease #?
- 4. What is the Lease #?
- 5. When was Mortgage **#4020123** discharged?
- 6. How many Effective instruments?
- 7. Are there any easements?





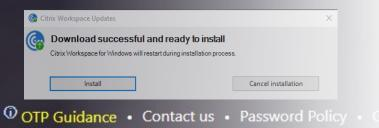


## **Trouble Shooting**



Server not expecting current user inputs. Please try a contact your administrator.

#### What to do if system is down?



Reach out to get system update

Use of the Public Land Registry

Report to RC for tracking purposes

Arrangements for urgent items



## List of Contacts



**Brenda Power** First Nation Land Registry Registration Officer

p. 819-743-4739

e. <u>brenda.power@canada.ca</u>

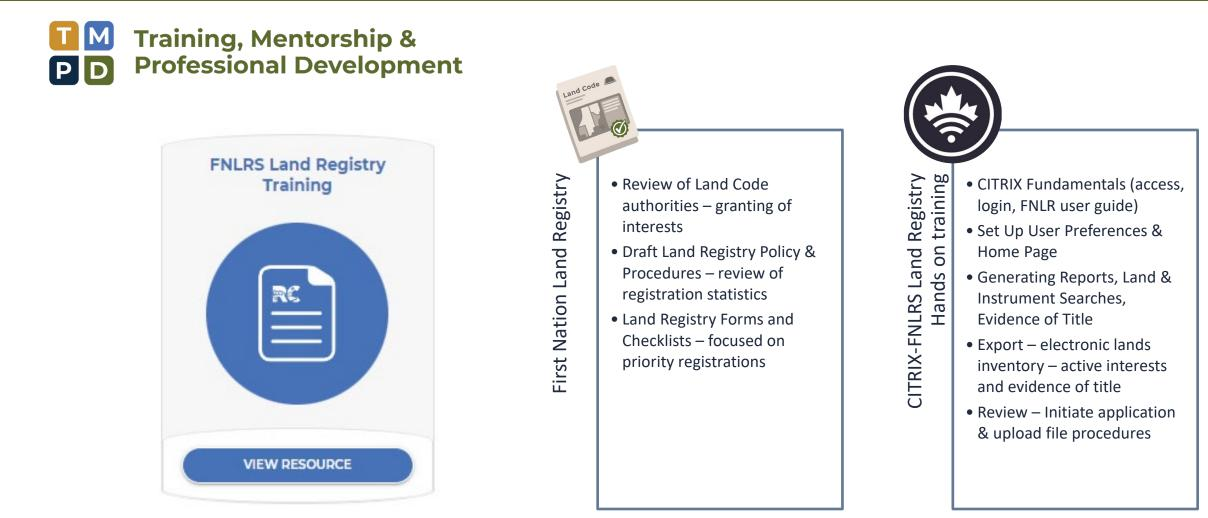


Angie Derrickson FNLM Resource Centre Land Registry Training

p. 778-657-5762

e. aderrickson@labrc.com

### First Nation Land Registry - Direct Community Support (1:1)









### Pre-Application – LGO Checklist

#### Land Registry Procedures

- 1. Administrative Procedures
- 2. Parcel Research
- 3. Internal Review
  - Lands Office Checklist
  - Land Registry Forms
  - Additional Consent
- 4. Approved Package
- 5. Citrix Add Instrument
- 6. Return Registration
- 7. Update Internal Systems

NOTE: Any outstanding issues are clearly identified on the checklist, hold registration until issues are clarified



Land Registry Procedures

ST NATIONS ID MANAGEMENT SOURCE CENTRE Instrument Type:

The following checklist has been created from best practices of Land Code First Nations across Canada.

#### Administrative Procedures

- Official record(s) of incoming mail, courier and/or hand delivered document(s), including phone calls and emails pertaining to the transaction
- Official receipt of Registration Fees and other applicable fees
- One (1) signed original document (including any consents that may be required) for processing and to retain in the Lands File System. (see document management policy)

#### Parcel Research

- FNLRS Parcel Abstract Report (PAR) Review and confirm interests/encumbrances on parcel Review Lands File System to ensure there no outstanding issues: cross reference with
- Review Lands File System to ensure there no outstanding issues; cross reference with housing and other departments as may be required

#### Internal Reviev

- Lands Office Checklist Due diligence tasks were reviewed from the cover letter, document, parcel abstract report (PAR), tax search, etc.: o. Legal Description - Lot, Plan, Reserve, PIN
  - Parties Lessor, Lessee, Addresses
- Execution Date date signed on the Land Registry Form
   Applicant Legal firm, Contact, Phone/email
- Applicant Legal firm, Contact, Phone/email
   Transaction Details Proposed use, Term, Expiry Date
- o Transaction Details Proposed use, Term, Expiry Date
   o Compliance with Law(s)
- Letter from Locatee (if applicable) CP interest runs with legal description on Lease
- Outstanding Mortgage if yes, letter of undertaking that it will be discharged from title
- Reviewed by Property Manager
   Original Certified Officer's signature by Land
- Original Certified Officer's signature by Land Registry Form, or Affidavit of Witness
   Lands File reviewed for any outstanding items
- Survey complies with survey requirements
   Taxation Folio/Poll number for cross referencing, ensure
- Taxation Folio/Roll number for cross referencing, ensure Fees paid to date (if applicable)
   Utilities review for outstanding issue and/or fees are paid to date (if applicable)
- Complete sign & date checklist is complete to best of knowledge
- o Other ...
- NOTE: Any outstanding issues are clearly identified on the checklist, hold registration until issues are clarified



- Land Registry Form reviewed to comply with registry requirements:
   Sec. 1 Applicant name & contact information
- Sec. 2 PIN, legal description, reserve name, see PAR
- Sec. 3 Type of Interest & Registration No.), see PAR
   Sec. 4 "Instrument" marked
- bec. 4 Instrument: marked
   Sec. 5 Name of the Transferor and address, see PAR
- Sec. 5 Name of the Transferee and address, see P
   Sec. 6 Name of the Transferee and address
- Sec. 7 Declaration included
- Sec. 8 Execution(s):
- a) Officer Signature the Notary or Law office signed, including clear contact information
   b) Execution Date Clearly dated and not predated
   c) Party Signature signed and clear
- Additional execution(s), checked same as above
  Additional Consents required consents are attached to the transaction
  a good Usigned organization per desired.
- one (1) signed original copy per document

#### Approved Package

- All documents received First Nation approvals
- Scan Form/Instrument/Consents into one (.PDF) document
- Save file to Lands Upload Folder, rename file for easy retrieval

#### CITRIX – Add Instrument

- Log into CITRIX XenApp, open ILRS App
- Ensure FNLRS is selected
   Go to Instruments Tab & Click on "Add Instrument"
- Goto instruments rab & Click on Add instrument.
   Complete online application \*Note: enter detail in remarks field (e.g. Lease #, Sublease #)
- Save and Upload corresponding PDF file saved in Lands Upload Folder
- Once uploaded, and final review, click on the Edit button and change status radio button to "Received" to submit the instrument for Registration
- File original document(s) in secure location (e.g. fireproof cabinet) in the Land File System

#### **Return Registration**

- D Instrument is correctly reflected on the Parcel Abstract Report
- Each original has been stamped with registration number and date
- File one original copy in Land File System
   Return all remaining originals to the Applicant including the updated Parcel Abstract Report
- According to the applicant including the updated Parcel Abstract Report and Registration Fee receipt
- $\hfill\square$  Official record of outgoing mail, courier and/or hand delivered documents

#### Update Internal Systems

Training, Mentorship & Professional Development

Complete and distribute Interdepartmental Form (if applicable)
 Update Electronic Lands Inventory and/or Asset Management System (if applicable)



FIRST NATIONS AND MANAGEMENT RESOURCE CENTRE

	T LAND REPORTS	ANGIE DERRICKSON	SYSTEM MAINTENANCE	
Search Instruments				Add Instrument
SEARCH CRITERIA				HIDE 🔀
Registration Number	Legacy File Number	: Status:		
				$\checkmark$
Instrument Type:		O Purpose		
Pagistratian Start Data	Desistration End Da			<b>▼▼</b>
Registration Start Date	Registration End Da	ite Reserve		m 🔾
Province		Region:		
- •	~			✓ ۞
Band		PIN:		<b>a</b>
Crown Land		Legal Descr	iption	
		# O		٢
ADVANCED SEARCH CRITER	IA			sноw 🔂
SELECTED CRITERIA				HIDE 🔀
Registry: <pre> FNLRS OILF </pre>	RS $\bigcirc$ SGFNLRS $\square$ In	clude Sub-surface P	arcels	
			Search Clear	Report Save
SEARCH RESULTS				
SEARCH RESULTS				



НОМЕ І	NSTRUMENTS	EOT LAND	REPORTS	ANGIE DERRICKSON		CE
Search Ins	truments Inst	trument Detail	sΧ			Add Instrument
						nying this application
					nitting this application	elated applications and
	s are being su		i initi initi initi i	are to be registere	dy recorded, in other r	cidee appreciations and
						Save Cancel
INSTRUM	ENT STATUS					
Status					Registration	Date/Time
<ul> <li>Initiate</li> </ul>	d OPending	OReceived	OLand In	terest		
APPLICAT	ION					
Registry						
FNLRS						
Registrati	on Number		Date For	warded	Date Receive	ed
Originato	r File Referen	ices				
Origina	ator File Numb	per (	Driginator Na	ame (	Driginator File Type	
					Other	✓



LA	ND								☆		
La	Land Type										
۲	Parcel      Reserve      Ocrown Land										
Pa	Parcel(s)										
	PIN	Plan Number	Plan Type	Legal Description	Area	Unit of Measure	Reserve				
P					0.000	×		L.	?		
÷											

FIND PARCEL			
PIN	Legal Description		r the lot information followed
Plan Number	Plan Type	by	<u>v a percent sign</u> (wildcard) ✓
Parcel Type			
Reserve		Status	then select search
06156 - WHITEFISH LAKE 6 - ON	×		Active     ORetired
			Search Clear Cancel
SEARCH RESULTS			



LA	ND								☆		
La	Land Type										
۲	Parcel      Reserve      Ocrown Land										
Pa	Parcel(s)										
	PIN	Plan Number	Plan Type	Legal Description	Area	Unit of Measure	Reserve				
P					0.000	×		L.	?		
÷											

FIND PARCEL			
PIN	Legal Description		r the lot information followed
Plan Number	Plan Type	by	<u>v a percent sign</u> (wildcard) ✓
Parcel Type			
Reserve		Status	then select search
06156 - WHITEFISH LAKE 6 - ON	×		Active     ORetired
			Search Clear Cancel
SEARCH RESULTS			



FIND PARCEL			
PIN	Leg	jal Description	
	lot	129%	
Plan Number	Pla	п Туре	
			$\checkmark$
Parcel Type			
		$\checkmark$	
Reserve		Status	
06156 - WHITEFI	SH LAKE 6	appropriate pin from the	ORetired
	S S	earch results	Search Clear Cancel
SEARCH RESULTS			( 1 RECORDS OF 1 )
PIN	Legal Description	Plan Type	Plan Number
403022204 🧖	LOT 129	Canada Lands Surveys Record	77667

Parcel(s)	enter pin direc	tly or sea:	rch using bin	oculars		
PIN	Plan Number	Plan Type	Legal Description	Area	Unit of Measure	Reserve
403022222	## <b>*</b>			0.000	✓	9
+						



Par	cel(s)							
	PIN	Plan Number	Plan Type	Legal Description	Area	Unit of Measure	Reserve	
	403022204	77667	Canada Lands Surveys Record	LOT 129	0.000		06156 - WHITEFISH LAKE 6	×
+								
Рго	posed Reserve							
			<u> </u>					
*La	and Affected/Leg	al Description						
LO	T 129 CLSR 7766	7						

# 

INSTRUMENT		
*Instrument Type	Purpose	
210-BCR Allotment		~
*Instrument Date		
2017-01-05		
Actual Expiry Date		
OCPC/MO Number	FN Land Code	
IOGC Number		
Instrument Remarks		
		~
		~

GRAI	NTORS			
	Туре	Qualifier	Name	
+				

Туре	Qualifier	Name
		<b>-</b> 9
Туре		
OBand OCorporation OCrown Cana	ida ◉Individual ○Provincial/Territorial C	rown
*Qualifier		
None 🗸		
Last Name	First Name	
smith	john ×	
Registry Number		
- <b>-</b>		



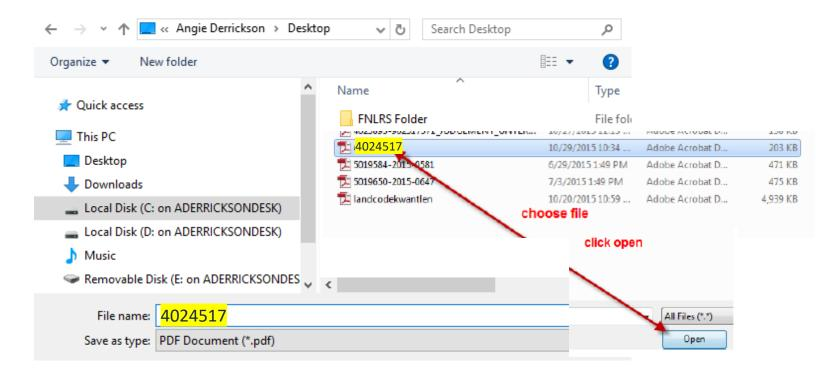


COMMUNICATION	
*Recipient	<ul> <li>enter recipient and save using</li> <li>the diskette</li> </ul>
*Contact Name	*Mode of Contact
Brenda Kalef	E-mail 🗸
Address	City
10 WELLINGTON ST	GATINEAU
Address1	Province
17TH FLOOR	QUEBEC 🗸
Address 3	Postal Code
	K1A 0H4
*Email Address	Telephone
brenda.power@aandc-aadnc.gc.ca	(819)997-9872
+	once complete select the overall save button
	to save the instrument entry
INSTRUMENT ACTIVITY	SHOW
	Save Cancel



	ENTS EOT	LAND REPORTS	ADF2 TEST 2	SYSTEM MAINT	ENANCE		
Search Instruments	Instrument D	etails ×				Add Instrument	
				Print App	lication	Edit Withdraw	
INSTRUMENT STAT	rus					HIDE 😒	
Status Initiated				$\mathbf{i}$	Registration	n Date/Time	
APPLICATION						HIDE 📚	
Upload File	note: or	nce the file is sa	ved after	not	te: You will	have access to print	
Registry	🗕 initiating	g you will see th	e upload			t or withdraw until you	
FNLRS		link		save to received status			
<b>Registration Nun</b>	ıber	Date For	warded		Date Receiv	ed	
4024517 🔶 🗕	You	will also see yo	our registration	number			
Originator File Re	eferences						
LAND						HIDE 🔀	
Land Type Parcel							
Parcel(s)							
PIN	Plan Number	r Plan Type	Legal Descri	otion Area	Unit of Measure	Reserve	
902007463	74927	Canada Land Surveys Reco	- IOT 10	0 0.000		08058 - TZEACHTEN 13	

Initiated		
APPLICATION		HIDE 😒
Hide Upload	$\bigcirc$	
	Browse Uplo	ad
Do not upload any docume disclosed.	you would browse your director	•
Registry	for the scanned image which ye	DU
FNLRS	saved earlier	
Registration Number 4024517	Date Forwarded	Date Received





	and the second		ww.aaonc-aanoc	100	
rançais eRI	P/CLSS	Help	Conta	ct Us	aadnc-aand
HOME INSTRUMENTS	EOT LAND	REPORTS	BRENDA KALEF	SYSTEM M	AINTENANCE
Search Instruments Instr	ument Details 🗙				
				Pr	int Application
INSTRUMENT STATUS					
<b>Status</b> Received					Registration [
APPLICATION					
<mark>Hide Upload</mark> Y:∖ <mark>4024517</mark> .pdf		Bro	owse Uplo	ad	
Do not upload any doci disclosed.	ments contain	ning persor	nal or confidentia	al informat	ion that should
Registry FNLRS					
Registration Number 4023900		Date Forw 2015-10-2			Date Receive 2015-10-29 1
Originator File Referen	ces				



$\times$	1	Fire		tion L			gister		
Français	eRIP/C	LSS	Help		Conta	ct Us	aadnc-aandc.g	c.ca	
HOME INSTRU	IENTS EOT	LAND	REPORTS	BRENDA K	ALEF	SYSTEM	MAINTENANCE		
Search Instrument	s Instrume	nt Details 🗙						<u>Add</u>	Instru
						F	Print Application	Edit	Dele
INSTRUMENT ST	ATUS								HI
<b>Status</b> Received							Registration Date	/Time	
APPLICATION									HI
Hide Upload File successfully 4024517-40245 Registry			your fi	le has bee	n suc	cessfull	y uploaded		
ENLRS									
Registration Nu	mber		Date Forv				Date Received		
4023900			2015-10-2	29			2015-10-29 10:14	1:24 AM	
<b>Originator File I</b>	References								



#### **IMPORTANT**

Please note, once you have uploaded your file you must move the instrument status to Received at this point the document has been submitted to the Registry and the received/registration date is locked in.

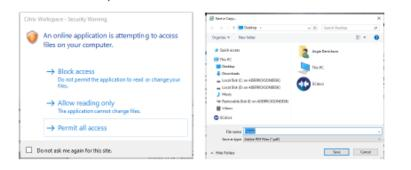
		Save Canc	el
INSTRUMENT STATUS			
Status	Registration Date/Time		
Initiated      OPending      OReceived	OLand Interest		
APPLICATION			
Registry			
FNLRS			
Registration Number 4024517	*Date Forwarded 2016-02-29	*Date Received 2016-02-29	
Originator File References			
+			

### Printing & Saving from Citrix

- 1. Once you have generated a Report or opened a PDF, you will find some basic commands at the bottom of the window
- 2. Here are some basic commands you will find on the printable document/report's floating tool bar:



- a) Save a copy: click this to save the report to a specific location on your computer.
- b) Print file: click this button and your default printer will be chosen as the printer where the report will be printed. If necessary, specify the printer where you wish to print report.
- c) Show previous page/Show next page arrows: click the up and down arrows to navigate the report one page at a time".
- d) Page Numbers: enter a page number in the field provided and click [Enter] to go directly to that page in the report.
- e) Zoom out /Zoom in: click the plus or minus icons to increase/decrease the magnification of the page.
- f) Show Adobe Reader toolbar: click the Adobe symbol to hide the floating toolbar and to display the main menu toolbar in Adobe.
- 3. Select SAVE a copy of the document, a "Citrix Workspace Security Warning" pop up menu may appear, click "Permit all access" this will load your Local Disk Drives.

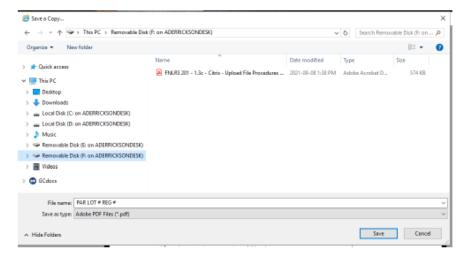


4. Once you have access to your Local Disk Drive, you can navigate between the Citrix Workspace App and your Desktop Files (C:/User/Name/Desktop/...) or USB Removable Disk Files (E:/...) then name and save your file for retrieval and printing on your local printer. See Desktop and USB navigation samples below:

#### Example: Save to Desktop, suggest that you can create an "FNLRS" folder to organize these files

Save a Copy				
- 🥚 个 📃 > This PC -> Local Disk (Ci on	ADERRICKSONDESK) > Users > Angle Derrickson >	Desktop v Ö	Search Desktop	مر
Organize * New folder				ii • (
Ouick access	Name	Date modified	Туря	Size
T CONCE ACCESS	FNLRS Reports	2021-10-28 11:40 AM	File folder	
This PC	FINLRS UPLOADS	2021-10-26 2:51 PM	File folder	
Desktop	HP	2020-10-19 9:14 AM	File folder	
👃 Downloads	ILRS Reports	2021-07-14 2i21 PM	File folder	
Local Disk (C: on ADERRICKSONDESK)	Notes	2021-06-28 10:46 AM	File folder	
Local Disk (D: on ADERRICKSONDESK)	FN Land Registry Policy & Procedures - Draft v.1	2021-09-08 2:09 PM	Adobe Acrobat D	1,022 K
Music				
Removable Disk (E: on ADERRICKSONDESK)				
Videos				
GC docs				
File name: PAR LOT # REG #				
Save as type: Adobe PDF Files (".pdf)				
Hide Folders			Open	Cancel

#### Example: Save to USB





Training, Mentorship & Professional Development



### First Nation National Land Registry (FNNLR)





labrc.com/fnnlr/



### Land Register Information

#### **Goal**: Expand available land information



#### **Land Maps**

Reserves •

Parcels

- Including Sub-PINs
- Surveyed & mapped
- Primary Instrument/ Interest
- Land Code exclusion areas
- FN-specific map features

#### Land Records

Select data regarding:

- 1. Civic addresses
- 2. Valuation / taxation data
- 3. Land use / zoning data
- 4. Environmental concerns
- 5. Property notes

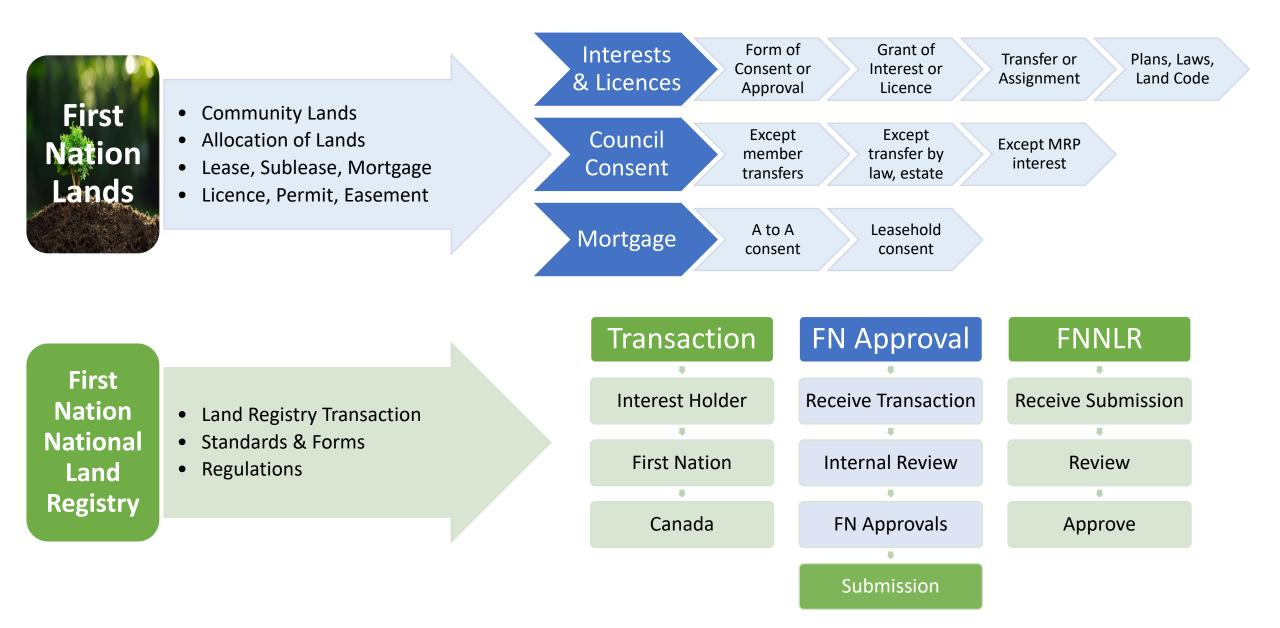
#### Core **Land Register**

- First Nations
- Land Laws,
- EOTs Reserves
- Certificates • Lands Set Aside • 'All Nations'
- Parcels e.g., Land Code • Instruments
- Land Admin
  - - Excluded lands





### Registration on First Nation Lands



### **FNNLR Next Steps**

- Federal Budget announced \$35.3M
- Apr 18, 2023, Special Chiefs Meeting to provide FNNLR Update – River Rock Resort, Richmond, BC
- Sep 2023 LAB-AGM to include RegCo and Land Registry







labrc.com/fnnlr/

• Based on this week's training session do you have any additional feedback into the design and considerations of the new FNNLR?



labrc.com/fnnlr/



### **Questions & Discussion**



**Resources Listed In Presentation** 

- First Nation Profiles Interactive Map
   <u>https://geo.aadnc-aandc.gc.ca/cippn-fnpim/index-eng.html</u>
- First Nations Gazette: https://fng.ca/
- Framework Agreement Signatory First Nations
   <u>https://labrc.com/signatory-first-nations/</u>
- Land Registry Public Site (ILRS-FNLRS-SGFNLRS) <u>https://services.aadnc-</u> <u>aandc.gc.ca/ilrs\_public/Home/Home.aspx?lang=en</u>
- Electronic Registry Index Plan (eRIP)
   <u>https://geo.aandc-aadnc.gc.ca/erip-prre/index-eng.html</u>
- Canada Lands Survey System (CLSS)
   <u>https://clss.nrcan-rncan.gc.ca/clss/plan/search-recherche/</u>
- LAB-RC <u>www.LABRC.com</u>





F

# **THANK YOU**

### For more information, please contact us!



