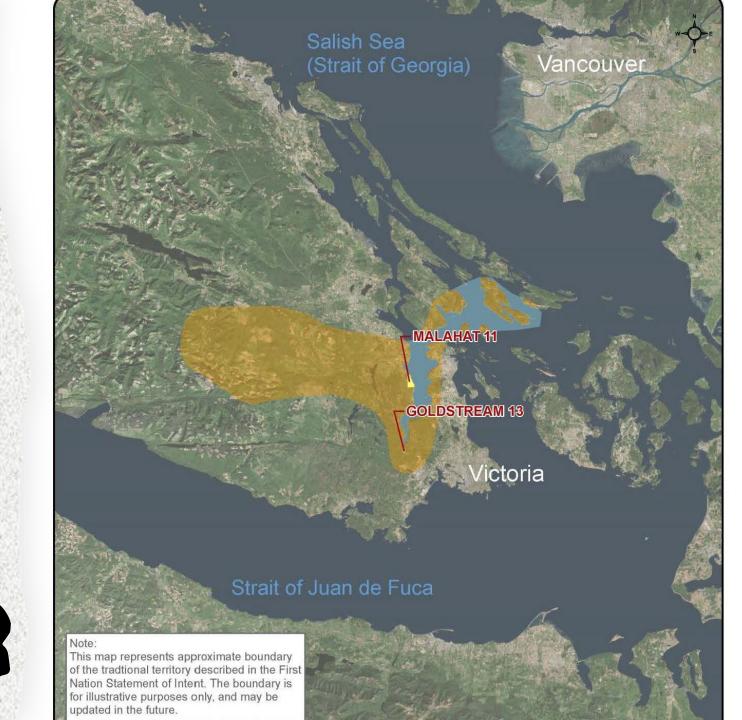
Malahat Nation

Environmental Review Policy

Melissa Tokarek, Director of Land

MA'LE-'H'XE'L' / MÁLEXEŁ

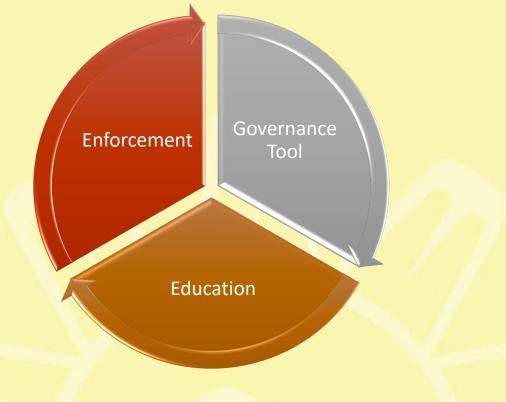
- Just over 350 members
 (about half living on reserve)
- 597 acres on 2 reserves
- 3 languages
 (HUL'QUMI'NUM, SENĆOŦEN, Samish)
- Operational Land Code Nation 2015





Key Strategic Document

- **Comprehensive Community Plan**
- Land Use Plan
- Environmental Management Plan





Community Values

Community Growth

Community Service

Community Unity

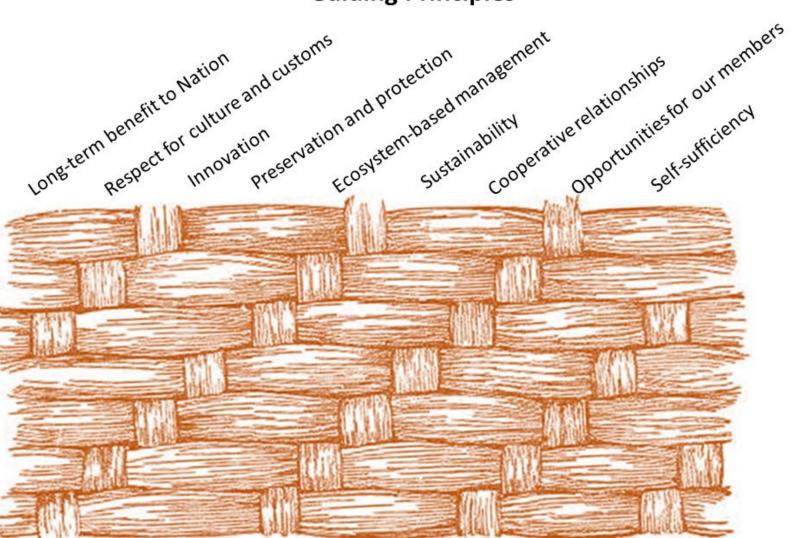
Cultural Continuity

Cultural Respect

Empowerment & Leadership

Government Transparency

Guiding Principles



Community Growth

Business and economic development on-reserve is relevant to the membership and provides local access to services.

Objective 3: Economic growth and environmental protection are well-balanced.

Cultural Respect

Malahat culture and values are well-known, acknowledged, and embraced.

Objective 3: Malahat's natural beauty is celebrated and environmental stewardship recognized.





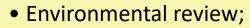
Value

Value

5

- Land Use Plan (2018) designated Management Zone
- Focus was on Business Park
- Interim Development Process
- Priority to integrate environmental protection into development process





- Sustainable resource management and development;
- Culturally valuable resources;
- Groundwater and surface water management;
- Contaminated water and soils;
- Waste management;
- Air quality;
- Fish and fish habitat;
- Wildlife and habitat protection; and
- Invasive species management.



MALAHAT NATION LANDS GOVERNANCE DEPARTMENT Development Permit Pre-Application Checklist

ahat Under Section 21.2 of the Malahat Nation Land Code

	1.07			DECED (F	DIN
Legal Description:	LOT	PLAN OF SURVEY		RESERVE	PIN:
Lessee / Name of Developmer	Lessee / Name of Development:		Lease No.:		Modification No.:
		Residential			
		Commercial			
Applicant Mailing Address:					
	1				

Complete Pre-Application Requirement Checklist

Preliminary Concept / Site Plan - include current on-site features, proposed builidings, site changes, community use spaces, etc. Current Site Condition - include coloured photographs Survey Plan - include survey plan				
Survey Plan - include survey plan				
Parcel Abstract Report (PAR) - includes no encumbrances that would prevent development				
Environmental Review - see Environmental Review Policy				
Does the proposed Project conform to the Malahat Nation Land Use Plan?				
Yes No				
If No, discuss with the Lands and Governance Department before proceeding with the Development Permit Application				
Does the proposed Project require the subdivision of a parcel of land?				
Yes No				
If Yes, discuss with the Lands and Governance Department before proceeding with the Development Permit Application				

Completed By:

Date:

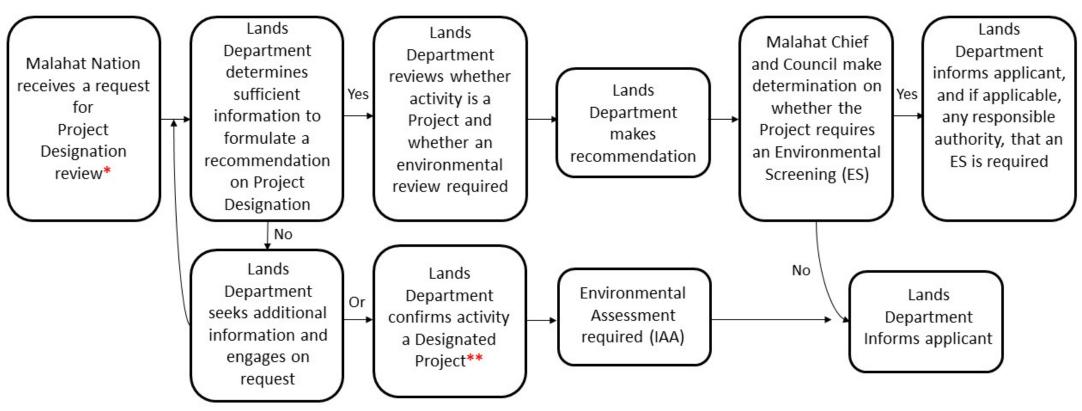
THIS DOCUMENT HAS BEEN REVIEWED BY THE MALAHAT NATION LANDS GOVERNANCE OFFICE AND TO THE BEST OF OUR KNOWLEDGE AND BELIEF THE DOCUMENTATION IS SATISFACTORY BASED UPON INFORMATION PROVIDED BY THE SOLICITOR(S) OF THE LESSOR/LESSEE AND INFORMATION PROVIDED TO US BY OTHER INTERNAL DEPARTMENTS OF THE MALAHAT NATION.

- Integrate Development, Interest and Environmental Process
- Easy, streamlined process for members and developers
- Establish communication and expectations early



Malahat Nation Environmental Review Process Request for Determination of Project Designation

> * See Appendix B of Environmental Review Policy for information requirements ** See Appendix A for Designated Projects requiring an Environmental Assessment



Contact the Lands Governance Department for environmental review requirements at lands@malahatnation.com or visit https://malahatnation.com/governance/laws/environmental-review-policy/

